çor conservation globally Journal of Threatened Taxa

suíldíng evídence

10.11609/jott.2024.16.2. 24615-24818 www.threateneataxa.org

> 26 February 2024 (Online & Print) 16(2):24615-24818 ISSN 0974-79t07 (Online) ISSN 0974-7893 (Print)



Open Access



## ISSN 0974-7907 (Online); ISSN 0974-7893 (Print)

Publisher

Wildlife Information Liaison Development Society www.wild.zooreach.org Host Zoo Outreach Organization www.zooreach.org

43/2 Varadarajulu Nagar, 5<sup>th</sup> Street West, Ganapathy, Coimbatore, Tamil Nadu 641006, India Registered Office: 3A2 Varadarajulu Nagar, FCI Road, Ganapathy, Coimbatore, Tamil Nadu 641006, India Ph: +91 9385339863 | www.threatenedtaxa.org

Email: sanjay@threatenedtaxa.org

### EDITORS

Founder & Chief Editor

### Dr. Sanjay Molur

Wildlife Information Liaison Development (WILD) Society & Zoo Outreach Organization (ZOO), 43/2 Varadarajulu Nagar, 5<sup>th</sup> Street West, Ganapathy, Coimbatore, Tamil Nadu 641006, India

## Deputy Chief Editor

**Dr. Neelesh Dahanukar** Noida, Uttar Pradesh, India

### Managing Editor

Mr. B. Ravichandran, WILD/ZOO, Coimbatore, Tamil Nadu 641006, India

### Associate Editors

Dr. Mandar Paingankar, Government Science College Gadchiroli, Maharashtra 442605, India Dr. Ulrike Streicher, Wildlife Veterinarian, Eugene, Oregon, USA Ms. Priyanka Iyer, ZOO/WILD, Coimbatore, Tamil Nadu 641006, India Dr. B.A. Daniel, ZOO/WILD, Coimbatore, Tamil Nadu 641006, India

### **Editorial Board**

Dr. Russel Mittermeier

Executive Vice Chair, Conservation International, Arlington, Virginia 22202, USA

### Prof. Mewa Singh Ph.D., FASc, FNA, FNASc, FNAPsy

Ramanna Fellow and Life-Long Distinguished Professor, Biopsychology Laboratory, and Institute of Excellence, University of Mysore, Mysuru, Karnataka 570006, India; Honorary Professor, Jawaharlal Nehru Centre for Advanced Scientific Research, Bangalore; and Adjunct Professor, National Institute of Advanced Studies, Bangalore

### Stephen D. Nash

Scientific Illustrator, Conservation International, Dept. of Anatomical Sciences, Health Sciences Center, T-8, Room 045, Stony Brook University, Stony Brook, NY 11794-8081, USA

Dr. Fred Pluthero

### Toronto, Canada

Dr. Priya Davidar

Sigur Nature Trust, Chadapatti, Mavinhalla PO, Nilgiris, Tamil Nadu 643223, India

### Dr. Martin Fisher

Senior Associate Professor, Battcock Centre for Experimental Astrophysics, Cavendish Laboratory, JJ Thomson Avenue, Cambridge CB3 0HE, UK

### **Dr. John Fellowes**

Honorary Assistant Professor, The Kadoorie Institute, 8/F, T.T. Tsui Building, The University of Hong Kong, Pokfulam Road, Hong Kong

### Prof. Dr. Mirco Solé

Universidade Estadual de Santa Cruz, Departamento de Ciências Biológicas, Vice-coordenador do Programa de Pós-Graduação em Zoologia, Rodovia Ilhéus/Itabuna, Km 16 (45662-000) Salobrinho. Ilhéus - Bahia - Brasil

### Dr. Rajeev Raghavan

Professor of Taxonomy, Kerala University of Fisheries & Ocean Studies, Kochi, Kerala, India

## English Editors

Mrs. Mira Bhojwani, Pune, India Dr. Fred Pluthero, Toronto, Canada Mr. P. Ilangovan, Chennai, India Ms. Sindhura Stothra Bhashyam, Hyderabad, India

### Web Development

Mrs. Latha G. Ravikumar, ZOO/WILD, Coimbatore, India

#### Typesetting

Mrs. Radhika, ZOO, Coimbatore, India Mrs. Geetha, ZOO, Coimbatore India Fundraising/Communications Mrs. Payal B. Molur, Coimbatore, India

#### Subject Editors 2020–2022

### Fungi

- Dr. B. Shivaraju, Bengaluru, Karnataka, India
- Dr. R.K. Verma, Tropical Forest Research Institute, Jabalpur, India
- Dr. Vatsavaya S. Raju, Kakatiay University, Warangal, Andhra Pradesh, India Dr. M. Krishnappa, Jnana Sahyadri, Kuvempu University, Shimoga, Karnataka, India
- Dr. K.R. Sridhar, Mangalore University, Mangalagangotri, Mangalore, Karnataka, India
- Dr. Gunjan Biswas, Vidyasagar University, Midnapore, West Bengal, India
- Dr. Kiran Ramchandra Ranadive, Annasaheb Magar Mahavidyalaya, Maharashtra, India

### Plants

- Dr. G.P. Sinha, Botanical Survey of India, Allahabad, India
- Dr. N.P. Balakrishnan, Ret. Joint Director, BSI, Coimbatore, India
- Dr. Shonil Bhagwat, Open University and University of Oxford, UK
- Prof. D.J. Bhat, Retd. Professor, Goa University, Goa, India
- Dr. Ferdinando Boero, Università del Salento, Lecce, Italy
- Dr. Dale R. Calder, Royal Ontaro Museum, Toronto, Ontario, Canada
- Dr. Cleofas Cervancia, Univ. of Philippines Los Baños College Laguna, Philippines
- Dr. F.B. Vincent Florens, University of Mauritius, Mauritius
- Dr. Merlin Franco, Curtin University, Malaysia
- Dr. V. Irudayaraj, St. Xavier's College, Palayamkottai, Tamil Nadu, India
- Dr. B.S. Kholia, Botanical Survey of India, Gangtok, Sikkim, India
- Dr. Pankaj Kumar, Department of Plant and Soil Science, Texas Tech University, Lubbock, Texas, USA.
- Dr. V. Sampath Kumar, Botanical Survey of India, Howrah, West Bengal, India
- Dr. A.J. Solomon Raju, Andhra University, Visakhapatnam, India
- Dr. Vijayasankar Raman, University of Mississippi, USA Dr. B. Ravi Prasad Rao, Sri Krishnadevaraya University, Anantpur, India
- Dr. K. Ravikumar, FRLHT, Bengaluru, Karnataka, India
- Dr. Aparna Watve, Pune, Maharashtra, India
- Dr. Qiang Liu, Xishuangbanna Tropical Botanical Garden, Yunnan, China
- Dr. Noor Azhar Mohamed Shazili, Universiti Malaysia Terengganu, Kuala Terengganu, Malaysia
- Dr. M.K. Vasudeva Rao, Shiv Ranjani Housing Society, Pune, Maharashtra, India
- Prof. A.J. Solomon Raju, Andhra University, Visakhapatnam, India
- Dr. Mandar Datar, Agharkar Research Institute, Pune, Maharashtra, India
- Dr. M.K. Janarthanam, Goa University, Goa, India
- Dr. K. Karthigeyan, Botanical Survey of India, India
- Dr. Errol Vela, University of Montpellier, Montpellier, France
- Dr. P. Lakshminarasimhan, Botanical Survey of India, Howrah, India Dr. Larry R. Noblick, Montgomery Botanical Center, Miami, USA
- Dr. K. Haridasan. Pallavur. Palakkad District. Kerala. India
- Dr. Analinda Manila-Fajard, University of the Philippines Los Banos, Laguna, Philippines
- Dr. P.A. Sinu, Central University of Kerala, Kasaragod, Kerala, India
- Dr. Afroz Alam, Banasthali Vidyapith (accredited A grade by NAAC), Rajasthan, India
- Dr. K.P. Rajesh, Zamorin's Guruvayurappan College, GA College PO, Kozhikode, Kerala, India
- Dr. David E. Boufford, Harvard University Herbaria, Cambridge, MA 02138-2020, USA
- Dr. Ritesh Kumar Choudhary, Agharkar Research Institute, Pune, Maharashtra, India
- Dr. A.G. Pandurangan, Thiruvananthapuram, Kerala, India

Dr. Navendu Page, Wildlife Institute of India, Chandrabani, Dehradun, Uttarakhand, India Dr. Kannan C.S. Warrier, Institute of Forest Genetics and Tree Breeding, Tamil Nadu, India

#### Invertebrates

- Dr. R.K. Avasthi, Rohtak University, Haryana, India
- Dr. D.B. Bastawade, Maharashtra, India
- Dr. Partha Pratim Bhattacharjee, Tripura University, Suryamaninagar, India
- Dr. Kailash Chandra, Zoological Survey of India, Jabalpur, Madhya Pradesh, India
- Dr. Ansie Dippenaar-Schoeman, University of Pretoria, Queenswood, South Africa Dr. Rory Dow, National Museum of natural History Naturalis, The Netherlands
- Dr. Brian Fisher, California Academy of Sciences, USA
- Dr. Richard Gallon, llandudno, North Wales, LL30 1UP
- Dr. Hemant V. Ghate, Modern College, Pune, India
- Dr. M. Monwar Hossain, Jahangirnagar University, Dhaka, Bangladesh

For Focus, Scope, Aims, and Policies, visit https://threatenedtaxa.org/index.php/JoTT/aims_scope For Article Submission Guidelines, visit https://threatenedtaxa.org/index.php/JoTT/about/submissions For Policies against Scientific Misconduct, visit https://threatenedtaxa.org/index.php/JoTT/policies_various	
	continued on the back inside cover

Cover: Common Keeled Skink Eutropis carinata in oil pastels, colour pencils, & micron pen adapted from photograph by H. Byju © Pooja Ramdas Patil.

<u>.</u>\_\_\_\_\_

Journal of Threatened Taxa | www.threatenedtaxa.org | 26 February 2024 | 16(2): 24646-24657

ARTICLE

ISSN 0974-7907 (Online) | ISSN 0974-7893 (Print)

https://doi.org/10.11609/jott.8799.16.2.24646-24657

#8799 | Received 21 October 2023 | Final received 24 December 2023 | Finally accepted 10 January 2024

# Avifaunal assemblage patterns in Bharathapuzha River Basin, Kerala, India

Pazhayattuparambil Narayanan Anoop Raj 1 (b), Avadhoot Dilip Velankar 2 (b) & Padmanabhan Pramod 3 (b)

<sup>1,3</sup> Salim Ali Centre for Ornithology and Natural History, South India Centre of Wildlife Institute of India, Anaikatty (Post), Coimbatore, Tamil Nadu 641108, India.

<sup>1</sup>Manipal Academy of Higher Education (MAHE), Madhav Nagar, Manipal, Karnataka 576104, India.

<sup>1</sup>Siddharth Foundation, No 26, Abbas Garden, TVS Nagar, Coimbatore, Tamil Nadu 641025, India.

<sup>2</sup>12, Saisanket CHS, Ganeshwadi, Panchpakhadi, Thane, Maharashtra 400601, India.

<sup>1</sup>anupnarayanan1@gmail.com (corresponding author), <sup>2</sup>avadhoot.velankar@gmail.com, <sup>3</sup>neosacon@gmail

**Abstract:** Bharathapuzha, the second largest west-flowing river in the Western Ghats, originates from the northern and southern parts of the Palghat gap and debouches into the Arabian Sea at Ponnani. This river is exposed to high levels of anthropogenic pressures. This study looks into avifaunal assemblage patterns and the factors influencing the structure of bird communities in different ecological zones of the Bharathapuzha River Basin. The syntropic birds and flocking birds contribute variations in the bird community assemblage in the river basin. For the water-dependent and water-associated birds, mudflats, water flow, riverside vegetation, and distance from the forest were found to be the influencing factors in the migratory season. The study also emphasized the importance of protecting these river-associated habitats for the conservation of birds.

Keywords: Anthropogenic pressures, bird community, environmental factors, mudflats, Nila River, riverine birds, riverside vegetation, water flow, water-associated birds, water-dependent birds.

Editor: H. Byju, Coimbatore, Tamil Nadu, India.

Date of publication: 26 February 2024 (online & print)

OPEN

(cc)

(i)

Citation: Raj, P.N.A., A.D. Velankar & P. Pramod (2024). Avifaunal assemblage patterns in Bharathapuzha River Basin, Kerala, India. Journal of Threatened Taxa 16(2): 24646–24657. https://doi.org/10.11609/jott.8799.16.2.24646-24657

**Copyright:** © Raj et al. 2024. Creative Commons Attribution 4.0 International License. JoTT allows unrestricted use, reproduction, and distribution of this article in any medium by providing adequate credit to the author(s) and the source of publication.

Funding: Kerala State Biodiversity Board.

Competing interests: The authors declare no competing interests.

Author details: Anoop Raj is a doctoral student of Manipal Academy of Higher Education, Manipal and affiliated with SACON. He is a researcher in bird ecology with a wildlife biology science background. He is working on riverine bird communities of the Western Ghats for his Ph.D. Dr. Avadhoot Dilip Velankar is an independent researcher. His area of specialization is primatology. Dr. Padmanabhan Pramod is a senior principal scientist and head of the nature education programme at SACON. He has 27 years of research experience in the bird community, biodiversity assessment, and applied ornithology.

Author Contributions: ARPN - Study design, Field surveys, Data analysis and Preparation of manuscript, PP – Study design, Review, Preparation of manuscript, ADV – Data analysis, Preparation of manuscript.

Acknowledgements: I acknowledge the Kerala State Biodiversity Board for the funding through the doctoral fellowship programme. Also extending gratitude to Mrs. Nila, Mrs. Sheena, and Mr. Subhash for their constant support in data collection. I thank Mr. Anoop N.R. for his comments in improving the manuscript.







## INTRODUCTION

Bird species respond rapidly to any changes in the environment (Bühning-Gaese 1997; Waide et al. 1999; Donald et al. 2001; Suárez-Seoane et al. 2002; Benton et al. 2003; McCracken & Tallowin 2004; Batáry et al. 2007). The avian species diversity, richness, and abundance are determined by various factors such as migration, natality, mortality, and availability of food and niches (Fitzherbert et al. 2008; Jayapal et al 2009). Many researchers have attempted to study bird communities in the different habitats in the Western Ghats (Daniels 1989; Pramod 1995, Karanth et al. 2016) which provided useful information about the distribution trends. Most of these studies focused on forest ecosystems in the protected area network. Understanding the pattern of distribution of birds and their drivers in highly disturbed ecosystems outside the protected area network is less attempted (Garcia et al. 2010; Anand et al. 2010; Chandran & Vishnudas 2018; Variar et al. 2021).

From the origin to the mouth, the Bharathapuzha River passes through various landscapes and topographic conditions. Most ecosystems in the river basin are located outside the protected area network and are vulnerable to anthropogenic pressures. Deforestation in the hill region, construction of check dams, indiscriminate sand mining, the spread of weeds and invasive plants inside the river channel, expansion of monoculture plantations, encroachment and water pollution are the major threats to the river (John et al. 2019). In this study, we attempted to understand the pattern of avifaunal assemblage in the Bharathapuzha river basin which is highly disturbed due to anthropogenic pressures which destroyed the riverine habitats, water quality, and natural water flow.

### MATERIAL AND METHODS

## Study area

Bharathapuzha is a 6<sup>th</sup>-order river (Strahler 1964) having a large extent of production landscape in the basin (Jacob & Narayanaswami 1954; John et al 2019). The total area of the river drainage basin is 6186 km<sup>2</sup>, which includes 50 watersheds and 290 mini watersheds. Twenty-five percent of the river drainage basin comes under various protected areas (Raj & Azeez 2010; John et al. 2019). Silent Valley National Park, one of the important biodiversity hotspots in the country falls in this river basin. This river originates from the Thirumurthi hills of Anamalai and flows towards the west through the Palghat Gap until it drains into the Arabian Sea. Chitturpuzha, Kalpathipuzha, Gayathripuzha, and Thoothapuzha are major tributaries of this river which originates from the Western Ghats. These rivers play a crucial role in maintaining the water flow in the river.

## Study design

Field surveys were conducted in 453 km stretches of the river between the elevation gradient of 621-0 m. The intensive sampling area was selected using stratified sampling techniques. The area was stratified into three ecological zones based on the river flow, geomorphology, and ecological setting of the river. Thus, the sampling locations were classified into the upper reaches (headwaters), middle reaches (tributary), and lower reaches (main course and estuary) of the river which are henceforth termed ecological zones (Abell et al. 2008). Considering the extent of area available in these zones, the sampling locations and sampling efforts were distributed. Sampling was done in one non-migratory (April to October 2018) and two migratory seasons (November 2017–February 2018, and November 2018–February 2019). The riverine area in the basin was gridded into 1 km<sup>2</sup> grids. From these, 70 grids along the river channel were selected through random sampling for intensive study (Figure 1). In each grid, data on birds and associated environmental parameters were collected through 4-point counts (each 15-minute long) using the fixed width point count method (Reynolds et al. 1980). Thus, for the three seasons together, a total of 840-point counts of bird data collection were conducted from the sampling area. Observations were done 0600-1100 h and 1530-1900 h. Bird identification was done using field guides and photographs (Ali & Ripley 1983; Ali 1999; Karmierczak 2000; Grimmett et al. 2014).

## **Data preparation**

Data collected from 70 grids in three seasons (two migratory, one non-migratory) were tabulated and organized as 210 samples. Contingency tables were created as samples vs. species with abundance values as scores using the pivot table function in the spreadsheet package. Samples with no detection were removed from the tables.

### Bird group categories

The bird species recorded during the study period were classified into three groups as water-dependent birds (WDB), water-associated birds (WAB), and non-water-associated birds (NWAB).

Water-dependent birds (WDB) are the birds that use water as their most preferred habitat. This includes the

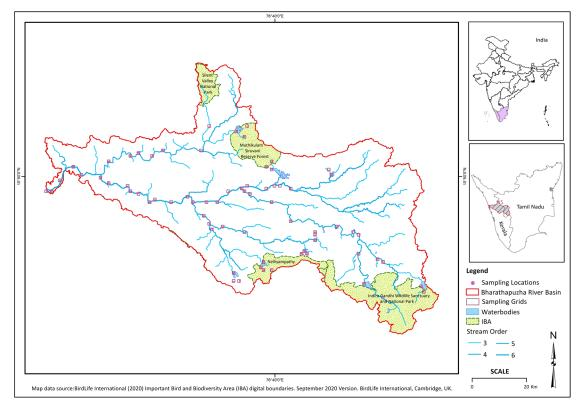


Figure 1. Location map of Bharathapuzha River Basin showing streams and sampling locations.

taxonomic groups such as Anseriformes, Suliformes, and a few members of Charadriiforms.

Water-associated birds (WAB) include the taxonomic groups such as Pelecaniformes, Ciconiformes, Gruiformes, Charadriiformes, and a few members of Coraciiforms, Passeriformes, and Accipitriformes.

Non-water-associated birds (NWAB) are the birds that don't use riverine habitats as primary habitats. Galliformes, Podicipediformes, Cuculiformes, Caprimulgiformes, Accipitriformes, Strigiformes, Trogoniformes, Bucerotiformes, Coraciiforms, Piciformes, Falconiformes, Psittaciformes, and Passeriformes come under this category.

### **Environmental parameters**

Data on 17 environmental parameters were collected. The parameters such as check dams, waste dumping, and artificial perches were recorded as presence and absence. Area of water channel, water flow, riverside vegetation, mudflats, sandbanks, rocks and barren land recorded in percentage (%) in a unit area by visual estimation. The canopy cover was recorded using the *Canopeo* (Patrignani et al. 2015). The distance from the nearest forest, agricultural land, and human settlements was collected on a km scale using the Google Earth Pro application. The temperature and rainfall data were collected from the Worldclim database for the study period.

### Analysis

To assess the community structure and its variation across ecological zones and seasons, non-metric multidimensional scaling (nMDS) was performed (Kruskal 1964; Borcard et al. 2011). For nMDS, the contingency table was prepared using one nonmigratory and migratory season data. Analysis was performed separately for WDB, WAB, and NWAB. Bray-Curtis dissimilarity index being sensitive to differences in abundances and does not rely on absences has been used extensively in community ecology (Schroeder & Jenkins 2018; Lorenzón et al. 2019). Hence, a distance matrix with Bray-Curtis dissimilarities was used for nMDS ordination. To determine if the clusters shown in nMDS ordination are statistically significant, ANOSIM was also performed using the Bray-Curtis dissimilarity matrix (Anderson & Walsh 2013). ANOSIM was performed using ecological zone and season as grouping variables.

Similarity Percentage (SIMPER) analysis was employed to further assess the contribution of the species to the dissimilarities between the grouping variables (Clarke 1993; White et al. 2005; Asefa et al. 2017).

To test the impact of environmental parameters on the community structure of WDB and WAB in migratory and non-migratory seasons, distance-based redundancy analysis was used (Legendre & Anderson 1999). First, a global model was performed by incorporating all non-auto-correlated environmental variables. Linear dependencies for all environmental variables were checked by computing variance inflation factors (VIF) for each variable. The variable reduction was performed using the forward selection method (Boccard et al. 2011) by including variables with VIF below 10. A most parsimonious model was computed using the environmental variables within  $\alpha$  = 0.05 during the forward selection method. The proportion of variation explained by each variable was calculated by adjusting the R<sup>2</sup> value with the R<sup>2</sup> value of the global model as the threshold.

All statistical analysis was performed in R statistical language (v4.3.2) with R Studio IDE (v2023.06.0). Vegan, a community ecology package was used to perform ordination and significance testing (Oksanen et al. 2013). Ordination graphs were generated using the package ggplot2 (Wickham 2016).

## RESULTS

## Bird assemblage patterns across ecozones and season

The study recorded 235 species of birds while employing the sampling protocols. There were 23 species of WDB, 49 species of WAB, and 163 NWAB recorded from the river basin.

## Water dependent birds

Ordination shows that the avifaunal community in the middle reaches is not distinct and completely overlaps within the upper and middle reaches (Figure 2). Some WDBs distinctly favored sites from either upper or lower reaches (nMDS: stress = 0.15, non-metric  $R^2$  = 0.97). The variation between ecological zones was more significant than within ecological zones (ANOSIM: R = 0.132, p <0.05). However, the bird community variation observed between migratory and non-migratory seasons was not significant (ANOSIM: R = 0.007, p <0.7).

Little Cormorants *Microcarbo niger*, Black-headed Gull *Chroicocephalus ridibundus*, Brown-headed Gull *Chroicocephalus brunnicephalus*, White-breasted Waterhen *Amaurornis phoenicurus*, Palla's Gull *Ichthyaetus ichthyaetus*, and Oriental Darter *Anhinga melanogaster* contributed to the community variation in the lower and middle reaches. Along with the abovementioned bird species, the presence of River Tern *Sterna aurantia* and Lesser Whistling Duck *Dendrocygna javanica* contributed to the community variation in

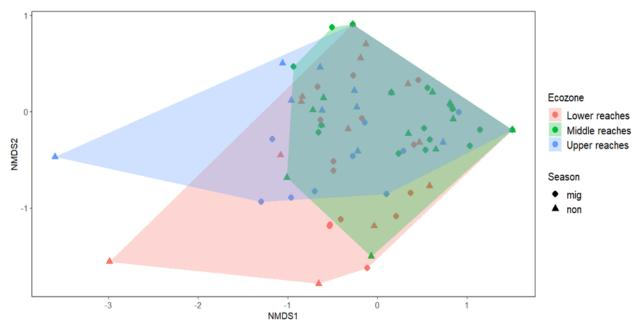


Figure 2. Non-metric multidimensional scaling (nMDS) for water-dependent birds (mig: migratory season; non: non migratory season).

the lower and upper reaches. Little Cormorant, Whitebreasted Waterhen, River Tern, and Lesser Whistling Duck contributed to the community variation between the middle and upper reaches.

## Water associated birds

The lower reaches and middle reaches have many sites with similar species composition, however, many sites recorded very distinct composition (nMDS: Stress = 0.219, Non-metric  $R^2 = 0.94$ ) (Figure 3). Similarly, several sites in the middle and lower reaches were similar in composition to the upper reaches. Also, lower and upper reaches have sites with unique compositions specific to the respective ecological zones. The variation between ecological zones is more significant than within ecological zones (ANOSIM: R = 0.159, p <0.05). While considering the lower reaches and upper reaches separately, the sites with unique compositions are more. Due to this, species composition between seasons is significantly different (ANOSIM: R = 0.039, p <0.05).

Cattle Egret Bubulcus ibis, Brahmini Kite Haliastur indus, Little Egret Egretta garzetta, Green Bee-eater

Merops orientalis, Indian Pond Heron Ardeola grayii, Asian Openbill Anastomus oscitans contributed maximum to the bird community variation between lower and middle reaches. A similar pattern was seen in the lower and upper reaches. Along with the other bird species White-throated Kingfisher Halcyon smyrnensis also contributed to the variation between middle and upper reaches. The presence of other species like Red-wattled Lapwing Vanellus indicus, Black-headed Ibis Threskiornis melanocephalus, Large Pied Wagtail Motacilla maderaspatensis, Common Sandpiper Actitis hypoleucos, Intermediate Egret Ardea intermedia, Chestnut-headed Bee-eater Merops leschenaulti, and Marsh Sandpiper Tringa stagnatilis had different abundances between ecological zones which resulted in dissimilarities evident in nMDS and ANOSIM.

## Non-water associated birds

The lower reaches, middle reaches, and upper reaches are distinct in species compositions (nMDS: Stress = 0.19, Non-metric  $R^2 = 0.96$ ) (Figure 4). However, most of the sites in the middle are similar in composition

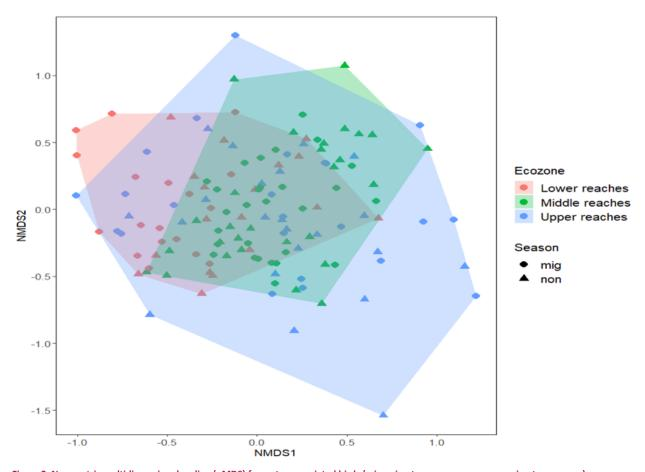


Figure 3. Non-metric multidimensional scaling (nMDS) for water-associated birds (mig: migratory season; non: non migratory season).

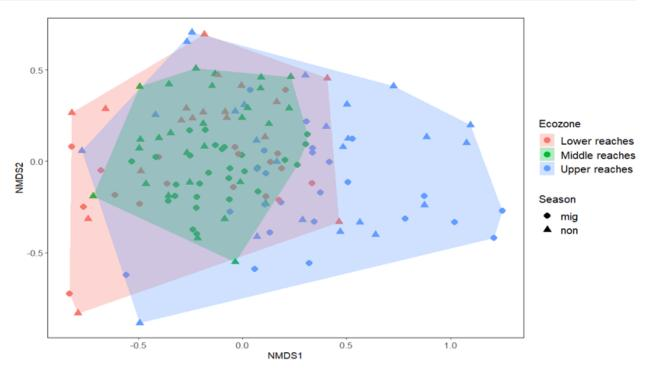
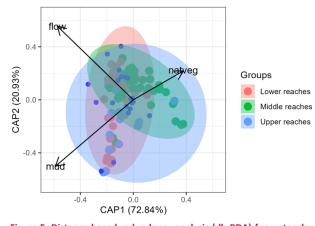


Figure 4. Non-metric multidimensional scaling (nMDS) for non-water associated birds (mig: migratory season; non: non migratory season).



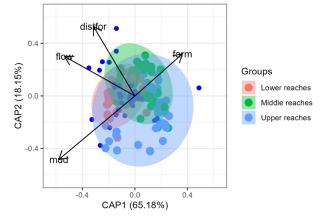


Figure 5. Distance-based redundancy analysis (db-RDA) for water-dependent birds in the migratory season.

Figure 6. Distance-based redundancy analysis (db-RDA) for water-associated birds in the migratory season.

with upper and lower reaches. Lower and upper reaches have more unique sites with NWABs than with WDBs and WABs. The variation between ecological zones is higher than within ecological zones (ANOSIM: R = 0.154, p <0.05). Some sites have unique seasonal assemblages of birds. This made composition in the migratory seasons, and seasonal variation significant (ANOSIM: R = 0.053, p <0.05).

In non-river-associated birds, differential abundances of synanthropic species were found to be contributing factors to dissimilarity between ecozones. House Crow *Corvus splendens*, Asian Palm Swift *Cypsiurus balasiensis*, Rock Pigeon *Columba livia*, Common Myna *Acridotheres tristis*, Yellow-billed Babbler *Turdoides affinis*, Largebilled Crow *Corvus macrorhynchos* and Barn Swallow *Hirundo rustica* contributed to the bird community variation between the lower and middle reaches; middle and upper reaches; and lower and upper reaches. The abundance variation of Black Kite *Milvus migrans* and Purple-rumped Sunbird *Leptocoma zeylonica*, also contributed much to these variations.

### Raj et al. 🖉 酬

# Factors Influencing Bird Community structure in Bharathapuzha river basin

Selected environmental parameters were analyzed using distance-based redundancy analysis (Db-RDA) for WDBs and WABs during the migratory season and nonmigratory seasons. The results are given below.

## Water-depended birds in migratory season

Db-RDA for WABs during migratory season showed that the constrained axis explained the significant variation (CAP1 Eigenvalue = 1.87 Proportion explained = 78.0%, CAP2 Eigenvalue = 0.52 Proportion explained = 21.9%) (Figure 5). Forward selection of environmental

	Variables	R <sup>2</sup>	R <sup>2</sup> Cum	AdjR <sup>2</sup> Cum	F	p value
1	Mudflats	0.048893593	0.04889359	0.04055055	5.8604059	0.016*
2	Water flow	0.023191219	0.07208481	0.05566153	2.8241889	0.047*
3	Check dams	0.011114354	0.08319917	0.05864200	1.3577732	0.251
4	Altitude	0.011698160	0.09489733	0.06228101	1.4346392	0.209
5	Farmland	0.009676843	0.10457417	0.06387300	1.1887671	0.287
6	Barren land	0.017266246	0.12184042	0.07350136	2.1431422	0.100
7	Riverside vegetation	0.026095423	0.14793584	0.09270946	3.3076214	0.039*
8	Sandbank	0.010357548	0.15829339	0.09536205	1.3166793	0.247
9	Temperature	0.006612920	0.16490631	0.09400213	0.8393903	0.391
10	Area of water channel	0.005256994	0.17016330	0.09113123	0.6651722	0.530
11	Distance from forest	0.004208018	0.17437132	0.08704521	0.5300614	0.660
12	Rocks	0.003517995	0.17788931	0.08210943	0.4407600	0.641
13	Waste dumping	0.003243874	0.18113319	0.07676781	0.4040647	0.646
14	Rainfall	0.003320936	0.18445412	0.07140816	0.4112761	0.740
15	Perches	0.002203425	0.18665755	0.06465618	0.2709098	0.863
16	Distance from human settlements	0.002033782	0.18869133	0.05757074	0.2481724	0.776

Table 1. Table 1. Forward selection of variables and adjusted R<sup>2</sup> for distance-based redundancy analysis (db-RDA) of water-dependent birds in the migratory season.

## Table 2. Forward selection of variables and adjusted R<sup>2</sup> for distance-based redundancy analysis (db-RDA) of water-dependent birds in the non-migratory season.

	Variables	R <sup>2</sup>	R²Cum	AdjR <sup>2</sup> Cum	F	p value
1	Altitude	0.04512	0.04512	0.02744	2.55158	0.072
2	Area of Water channel	0.03282	0.07794	0.04314	1.88627	0.172
3	Distance from forest	0.04089	0.11883	0.06799	2.4132	0.107
4	Temperature	0.03344	0.15227	0.08578	2.01166	0.108
5	Water flow	0.01454	0.16681	0.08349	0.87254	0.353
6	Farmland	0.0166	0.18341	0.08342	0.99612	0.315
7	Riverside vegetation	0.01542	0.19882	0.08198	0.92355	0.356
8	Check dam	0.01229	0.21111	0.07683	0.73204	0.459
9	Barren land	0.00748	0.21859	0.0657	0.44006	0.572
10	Mudflats	0.00529	0.22388	0.0514	0.30674	0.679
11	Sandbanks	0.00452	0.2284	0.0355	0.25777	0.709
12	Distance from human settlement	0.00437	0.23276	0.01865	0.24464	0.64
13	Sewage	0.003	0.23576	-0.0008	0.16473	0.75
14	Waste dumping	0.00221	0.23796	-0.0222	0.1187	0.846
15	Rain fall	0.0026	0.24057	-0.0442	0.13703	0.855
16	Rocks	0.00106	0.24163	-0.0695	0.05473	0.967

variables revealed that the Area of mudflats ( $R^2 = 0.048$ , F = 5.86, p <0.05), area of water flow ( $R^2 = 0.02$ , F = 2.82, p <0.05) and riverside vegetation ( $R^2 = 0.02$ , F = 3.30, p <0.05) to be affecting species composition in sites with 9.4% variation explained in Table 1.

# Water-depended birds during the non-migratory season

Db-RDA for WDBs during migratory season showed no constrained or unconstrained axis explaining significant variation. Forward selection of environmental variables also didn't show significant variation between bird community and environmental variables (Table 2).

### Water-associated birds in Migratory season

Db-RDA for water-associated birds during migratory explained that the constrained axis showed significant variation (CAP1 Eigenvalue = 2.51 Proportion explained = 65.1%, CAP2 Eigenvalue = 0.70, Proportion explained = 18.15%) (Figure 6). Forward selection of environmental variables revealed that the area of mudflats ( $R^2 = 0.05$ , F = 8.13, p <0.05) and area of water flow ( $R^2 = 0.02$ , F = 3.39, p <0.05), distance from forest ( $R^2 = 0.05$ , F = 8.13, p <0.05), and distance from farm ( $R^2 = 0.05$ , F = 8.13, p <0.05) weakly affected species composition in ecological zones with 9.4% variation explained in Table 3.

## Water-associated birds in Non-migratory season

Db-RDA for WABs during migratory season showed that only one constrained axis explained significant variation (CAP1 Eigenvalue = 0.46 Proportion explained = 46.7%, MDS1 Eigenvalue = 3.02 Proportion explained = 13.88%) (Figure 7). Forward selection of environmental variables revealed that the area of mudflats ( $R^2 = 0.05$ , F = 8.13, p <0.05) weakly affects species composition in ecological zones with 3.2% variation explained in Table 4.

## DISCUSSION

Bharathapuzha river basin has 262 species of birds with a significant number of residents and migrants which are distributed throughout the basin (Raj et al. 2023). This indicates the diversity of productive and heterogeneous habitats in the river basin.

This study showed that the bird species composition varied significantly between the ecological zones. This could be because of habitat heterogeneity, seasonal movement patterns, population changes, availability of food and space and climatic conditions in the ecological zones. Similar observations on bird communities were explained earlier by many (Meyer & Turner 1992; Namgail et al. 2017; Gonz'alez-Gajardo et al. 2009;

	Variables	R <sup>2</sup>	R <sup>2</sup> Cum	AdjR <sup>2</sup> Cum	F	p value
1	Mudflats	0.04575	0.04575	0.03873	6.52025	0.006*
2	Water flow	0.03512	0.08087	0.06725	5.15865	0.003*
3	Distance from forest	0.01891	0.09978	0.07963	2.81522	0.029*
4	Farmland	0.0182	0.11798	0.09145	2.74392	0.033*
5	Temperature	0.00924	0.12723	0.09417	1.39808	0.2
6	Riverside vegetation	0.00831	0.13553	0.09594	1.2586	0.234
7	Rainfall	0.01154	0.14707	0.10114	1.75851	0.123
8	Distance from human settlement	0.01035	0.15742	0.10516	1.58428	0.166
9	Perch	0.00667	0.16409	0.10531	1.02164	0.355
10	Altitude	0.00599	0.17008	0.10473	0.91724	0.379
11	Barren land	0.00499	0.17508	0.10306	0.76294	0.504
12	Waste dumping	0.00372	0.1788	0.09996	0.56611	0.644
13	Area of Water channel	0.00345	0.18224	0.09651	0.52276	0.675
14	Sewage	0.0035	0.18574	0.09306	0.52864	0.64
15	Check dam	0.00285	0.18859	0.08882	0.42777	0.829
16	Sandbanks	0.00258	0.19117	0.08422	0.38617	0.818
17	Rocks	0.00119	0.19236	0.07794	0.17628	0.981

Table 3. Forward selection of variables and adjusted R<sup>2</sup> for distance-based redundancy analysis (db-RDA) of water-associated birds in the migratory season.

	variables	R <sup>2</sup>	R <sup>2</sup> Cum	AdjR <sup>2</sup> Cum	F	p value
1	Mudflats	0.04636	0.04636	0.03192	3.20881	0.026*
2	Sandbanks	0.03052	0.07688	0.04848	2.14872	0.09
3	Riverside vegetation	0.02782	0.1047	0.06274	1.98887	0.091
4	Rock	0.0219	0.1266	0.07115	1.57952	0.168
5	Water flow	0.01709	0.14369	0.07463	1.23718	0.276
6	Barren land	0.02022	0.16391	0.08167	1.47528	0.177
7	Distance from human settlement	0.01327	0.17718	0.08118	0.9675	0.243
8	Distance from forest	0.01141	0.18859	0.07857	0.82981	0.537
9	Check dam	0.01118	0.19977	0.07559	0.81019	0.538
10	Perch	0.01081	0.21058	0.07209	0.7808	0.495
11	Rainfall	0.00853	0.21911	0.06573	0.61199	0.68
12	Area of water channel	0.00867	0.22778	0.0593	0.61734	0.671
13	Temperature	0.00585	0.23363	0.04913	0.41207	0.797
14	Farmland	0.00597	0.2396	0.03874	0.41588	0.828
15	Waste dumping	0.00795	0.24754	0.03049	0.54923	0.685
16	Sewage	0.00417	0.25171	0.01695	0.28391	0.892
17	Altitude	0.00223	0.25394	0.00028	0.1495	0.978

## Runge et al. 2015; Yang et al. 2022).

The bird community includes various species of flocking birds, colonial breeding birds and synanthropic birds. Their contribution to the variation was more visible due to the relatively high abundance. The high abundance of synanthropic species such as Red-vented Bulbul, Red-whiskered Bulbul, House Crow, and Black Drongo is considered as an indicator of human influence or urbanization (Plass & Wunderle 2013: Kurucz et al. 2021). They were found to be in high abundance in the upper reaches indicating that the habitats in the upper reaches are under anthropogenic pressure (John et al. 2019). Black Kite, Brahmini Kite, Cattle Egret, Rock Pigeon and House Crow were found in large numbers in the lower reaches. This indicates that the lower reaches of the river is highly urbanised and the generalist species thrive in the region.

The resident birds also contributed to the changes in the species composition. This could be because of their tolerance and adaptation to local fragmentation and disturbance (Rendón et al. 2008; Donaldson et al. 2016). Areas in the lower reaches provide wintering sites for many long-distance migrant birds. Black-headed Gull, Brown-headed Gull, and Pallas' Gull were found in high abundance in the lower reaches. This indicates that these migrant birds are highly dependent on the large waterbodies of the lower reaches.

## Environmental factors influencing the water-dependent and water-associated birds in the Bharathapuzha river basin.

The area of mudflats, area of water flow, riverside vegetation, distance from forest, and distance from farmland are the environmental parameters that have positively influenced the WDB and WAB bird communities' distribution. Various studies indicate the importance of mudflats and the area of water flow on the WAB communities (Bellio & Kingsford 2013; Aarif et al. 2014; Clemens et al. 2014; Murray & Fuller 2015; Luo et al. 2019).

Mudflats are one of the important ecosystems which determine the characteristics of the river channel. In the Bharathapuzha river basin, from the upper reaches to the lower reaches, mudflats are seen everywhere in various degrees. In some locations, mudflats form due to the natural flow of water, whereas in some areas it is created due to the check dams. In the upper and lower reaches, relatively more extensive mudflats are available for the WDB and WAB for foraging and resting. These mud flats are one of the most productive ecosystems and are reported to have high levels of benthic and soil biota (Dittmann 2008; Dissanayake 2019). The mud flats in the river basin are prone to high anthropogenic threats due to encroachment and sand mining. River-side farming is a common practice in the Bharathapuzha river basin.

## Raj et al. 🕖

The farmers here use these mudflats for farming during the summers. This extensively reduces the space and food availability of birds. Destruction or disappearance of these habitats can decrease the diversity of WDB and WAB. The study strongly recommends the protection and management of existing mudflats in the riverine area.

The area of water flow represents the percentage of water in the river channel. Bharathapuzha is a perennial river. The water level reduces drastically during the summers. Though the water is less in the river channel, the flow is continuous. The anthropogenic activities in the river have drastically interrupted the water flow. The construction of dams and check dams in various places has altered the natural flow. The large waders (herons, egrets, and storks) and shorebirds (plovers and sandpipers) prefer the shallow flowing water in the lower reaches. But the deep divers like kingfishers are seen mostly in the middle reaches. The ducks and cormorants prefer the stagnant water in the dams and check dams. This indicates that the changes in the water levels in the river channel influence the bird community. The study highlights the importance of maintaining the flow of the river to protect the birds and ecosystem in the river basin.

Riverside vegetation includes the vegetation patches seen on the riverside, inside the river channel, and the floating vegetation on the water. The egrets and herons are seen foraging in these habitats. The Whitebreasted Waterhen and Purple Moorhen were found nesting on floating vegetation. In many locations, the vegetation inside the water channel was created due to anthropogenic activities such as sand mining and check dam construction. Several bird species use this as a breeding and foraging ground. Large flocks of Cattle Egrets and little cormorants are seen in such vegetation. Apart from the birds, otters also are observed to use this area as their shelter which is prone to periodical fires in summer.

Distance from forest and distance from farmland shows a weak statistical significance in its effect on the bird communities. The lower reaches of the Bharathapuzha River are dominated by paddy cultivation. Most of the WAB depend on these habitats for foraging.

## CONCLUSION

The present study, recommends a systematic survey of the check dams and their effectiveness in the river basin. A regulation on check dam construction has to be brought into action and unwanted check dams should be removed to ensure the water flow. No significant correlations between most variables and birds were found in our study in the non-migratory season. The non-migratory season data collection was conducted from April 2018 to September 2018, in which the Kerala flood occurred. The flood in the Bharathapuzha River affected largely on the microhabitats and riverine ecosystems which in turn reflected on the environmental parameters collected during the survey. The recent trend in changes in rainfall patterns, floods and droughts in the river basin may affect the bird communities. Seasonal variation in river channels and resource availability needs to be studied in detail. In the present study, most of the study locations fell outside the protected area network. The bird diversity in the river basin shows the importance of the non-protected areas in biodiversity conservation (Raman & Sukumar 2002; Raman & Mudappa 2003; Raman 2006; Anand 2010; Raj et al. 2023). To protect these habitats which support bird diversity new strategies such as land-sharing with local communities are required which ensure effective biodiversity conservation over a large landscape like the Bharathapuzha river basin.

## REFERENCES

- Aarif, K.M., S.B. Muzaffar, S. Babu & P.K. Prasadan (2014). Shorebird assemblages respond to anthropogenic stress by altering habitat use in a wetland in India. *Biodiversity and Conservation* 23: 727– 740. https://doi.org/10.1007/s10531-014-0630-9
- Abell, R., M.L. Thieme, C. Revenga, M. Bryer, M. Kottelat, N. Bogutskaya & P.P. Petry (2008). Freshwater ecoregions of the world: a new map of biogeographic units for freshwater biodiversity conservation. *Bioscience* 58(5): 403–414. https://doi.org/10.1641/ B580507
- Ali, S. (1999). Birds of Kerala. Kerala Forests and Wildlife Department, Thiruvananthapuram, 520 pp.
- Ali, S. & S.D. Ripley (1983). A Pocket Guide to the Birds of the Indian Subcontinent. Bombay Natural History Society, Bombay, 354 pp.
- Anand, M.O., J. Krishnaswamy, A. Kumar & A. Bali (2010). Sustaining biodiversity conservation in human-modified landscapes in the Western Ghats: remnant forests matter. *Biological Conservation* 143(10): 2363–2374. https://doi.org/10.1016/j.biocon.2010.01.013
- Anderson, M.J. & D.C. Walsh (2013). PERMANOVA, ANOSIM, and the Mantel test in the face of heterogeneous dispersions: what null hypothesis are you testing? *Ecological Monographs* 83(4): 557–574. https://doi.org/10.1890/12-2010.1
- Asefa, A, A.B. Davies, A.E. McKechnie, A.A. Kinahan & B.J. van Rensburg (2017). Effects of anthropogenic disturbance on bird diversity in Ethiopian montane forests. *The Condor: Ornithological Applications* 119(3): 416–430. https://doi.org/10.1650/ CONDOR-16-81.1
- Batáry, P., A. Báldi & S. Erdős (2007). Grassland versus non-grassland bird abundance and diversity in managed grasslands: local, landscape and regional scale effects, pp. 45–55. In: Hawksworth, D.L. & A.T. Bull (eds). Vertebrate Conservation and Biodiversity. Topics in Biodiversity and Conservation, *Springer* (5): 871–881.

### Avifannal assemblage patterns in Bharathapuzha River Basin

https://doi.org/10.1007/978-1-4020-6320-6\_4

- Bellio, M. & R.T. Kingsford (2013). Alteration of wetland hydrology in coastal lagoons: Implications for shorebird conservation and wetland restoration at a Ramsar site in Sri Lanka. *Biological Conservation* (167): 57–68. https://doi.org/10.1016/j. biocon.2013.07.013
- Benton, T.G, J.A. Vickery & J.D. Wilson (2003). Farmland biodiversity: is habitat heterogeneity the key? *Trends in Ecology & Evolution* 18(4): 182–188. https://doi.org/10.1016/S0169-5347(03)00011-9
- Borcard, D., F. Gillet & P. Legendre (2011). Numerical Ecology with R. Springer, New York, 688 pp.
- Bühning-Gaese, K. (1997). Determinants of avian species richness at different spatial scales. *Journal of Biogeography* 24(1): 49–60. https://doi.org/10.1111/j.1365-2699.1997.tb00049
- Chandran, K. & C.K. Vishnudas (2018). A comparative study of mixedspecies bird flocks in a shaded coffee plantation and natural forest in Wayanad, Kerala. *Indian Birds* 14: 97–102.
- Clarke, K.R. (1993). Non-parametric multivariate analyses of changes in community structure. Australian Journal of Ecology 18: 117–143. https://doi.org/10.1111/j.1442-9993.1993.tb00438
- Clemens, R.S., A. Herrod & M.A. Weston (2014). Lines in the mud; revisiting the boundaries of important shorebird areas. *Journal* for Nature Conservation 22(1): 59–67. https://doi.org/10.1016/j. jnc.2013.09.001
- Daniels, R.J.R. (1989). Conservation strategy for the birds of the Uttara Kannada District. Ph.D. thesis. Indian institute of science, Bangalore, 238 pp
- Dittmann, S. (2008). Biodiversity and habitat characteristics of intertidal and estuarine mudflats of the Fleurieu Peninsula and Gulf St Vincent. Report for the Department for Environment and Heritage and Adelaide Mount Lofty Ranges Natural Resources Management Board, 52 pp.
- Donald, P.F., R.E. Green & M.F. Heath (2001). Agricultural intensification and the collapse of Europe's farmland bird populations. Proceedings of the Royal Society of London. Series B: *Biological Sciences* 268(1462): 25–29. https://doi.org/10.1098/rspb.2000.1325
- Donaldson, L., A.J. Woodhead, R.J. Wilson & I.M. Maclean (2016). Subsistence use of papyrus is compatible with wetland bird conservation. *Biological Conservation* 201: 414–422. https://doi. org/10.1016/j.biocon.2016.07.036
- Dissanayake, N.G. (2019). Biodiversity and ecological functioning of mudflat macrofauna in the Anthropocene. PhD thesis. Griffith University, Australia, 221 pp. https://doi.org/10.25904/1912/1396
- Fitzherbert, E.B., M.J. Struebig, A. Morel, F. Danielsen, C.A. Brühl, P.F. Donald & B. Phalan (2008). How will oil palm expansion affect biodiversity? *Trends in Ecology & Evolution* 23(10): 538–545. https:// doi.org/10.1016/j.tree.2008.06.012
- Garcia, C.A., S.A. Bhagwat, J. Ghazoul, C.D. Nath, K.M. Nanaya, C.G. Kushalappa & P. Vaast (2010). Biodiversity conservation in agricultural landscapes: challenges and opportunities of coffee agroforests in the Western Ghats, India. *Conservation Biology* 24(2): 479–488. https://doi.org/10.1111/j.1523-1739.2009.01386.x
- Gonz'alez-Gajardo, A., P.V. Sepúlveda & R. Schlatter (2009). Waterbird assemblages and habitat characteristics in wetlands: influence of temporal variability on species habitat relationships. *Waterbirds* 32: 225–234. https://doi.org/10.1675/063.032.0203
- Grimmett, R., C. Inskipp & T. Inskipp (2014). Birds of Indian Subcontinent. Oxford University Press, 528 pp.
- Jacob, K. & S. Narayanaswamy (1954). The Structural and Drainage Pattern of the Western Ghats in the Vicinity of Palghat Gap. Proceeding of National Institute of Science India 20(1): 101–118.
- Jayapal, R, Q. Qureshi & R. Chellam (2009). Importance of forest structure versus floristics to composition of avian assemblages in tropical deciduous forests of Central Highlands, India. *Forest Ecology* and Management 257(11): 2287–2295. https://doi.org/10.1016/j. foreco.2009.03.010
- John, J., N.R. Chithra & S.G. Thampi (2019). Prediction of land use/cover change in the Bharathapuzha river basin, India using geospatial techniques. *Environmental Monitoring and Assessment*

191: 1-15. https://doi.org/10.1007/s10661-019-7482-4

- Karanth K.K., V. Sankararaman, S. Dalvi, A. Srivathsa, R. Parameshwaran, S. Sharma, P. Robbins & A. Chhatre (2016). Producing Diversity: Agroforests Sustain Avian Richness and Abundance in India's Western Ghats. Frontiers in Ecology and Evolution 4: 111. https://doi.org/10.3389/fevo.2016.00111
- Karmierczak, K. (2000). A Field Guide to the Birds of India. Pica Press, U.K., 351 pp.
- Kurucz, K., J.J. Purger & P. Batary (2021). Urbanization shapes bird communities and nest survival, but not their food quantity. *Global Ecology and Conservation* 26: e01475. https://doi.org/10.1016/j. gecco.2021.e01475
- **Kruskal, J.B. (1964).** Multidimensional scaling by optimizing goodness of fit to a nonmetric hypothesis. *Psychometrika* 29(1): 1–27.
- Legendre, P. & M.J. Anderson (1999). Distance-based redundancy analysis: testing multispecies responses in multifactorial ecological experiments. *Ecological Monographs* 69(1): 1–24. https://doi. org/10.1890/0012-9615(1999)069[0001:DBRATM]2.0.CO;2
- Lorenzón, R.E., A.H. Beltzer, P.F. Olguin, E.J. León, L.V. Sovrano, C.E. Antoniazzi & A.L. Ronchi-Virgolini (2019). Temporal variation of bird assemblages in dynamic fluvial wetlands: seasonality and influence of water level and habitat availability. *Revista de Biología Tropical* 67(6): 1131–1145. https://doi.org/10.15517/rbt.v67i6.36734
- Luo, K., Z. Wu, H. Bai & Z. Wang (2019). Bird diversity and waterbird habitat preferences in relation to wetland restoration at Dianchi Lake, south-west China. Avian Research 10(1): 1–12. https://doi. org/10.1186/s40657-019-0162-9
- McCracken, D.I. & J.R. Tallowin (2004). Swards and structure: the interactions between farming practices and bird food resources in lowland grasslands. *Ibis* 146: 108–114. https://doi.org/10.1111/ j.1474-919X.2004.00360.x
- Meyer, W.B. & B.L. Turner (1992). Human population growth and global land-use/cover change. Annual Review of Ecology and Systematics 23(1): 39–61.
- Murray, N.J. & R.A. Fuller (2015). Protecting stopover habitat for migratory shorebirds in East Asia. *Journal of Ornithology* 156: 217– 225. https://doi.org/10.1007/s10336-015-1225-2
- Namgail, T, J.Y. Takekawa, S. Balachandran, E.C. Palm, T. Mundkur, V.M. Vélez, D. J. Prosser & S.H. Newman (2017). Himalayan thoroughfare: migratory routes of ducks over the rooftop of the world, pp. 30–44. In: *Bird Migration Across the Himalayas: Wetland Functioning amidst Mountains and Glaciers*. Cambridge University Press, 440 pp. https://doi.org/10.1017/9781316335420.005
- Oksanen, J.F., G. Blanchet, R.K.P. Legendre, P.R. Minchin, R.B. O'hara & G.L. Simpson (2013). Community ecology package "Package vegan." version 2.6-4. 1–295. https://CRAN.R-project.org/package=vegan.
- Patrignani, A. & T.E. Ochsner (2015). Canopeo: A powerful new tool for measuring fractional green canopy cover. Agronomy Journal 107(6): 2312–2320. https://doi.org/10.2134/agronj15.0150
- Plass, E.O.V. & J.M. Wunderle (2013). Avian distribution along a gradient of urbanization in northeastern Puerto Rico. *Ecological Bulletins* (54): 141–156.
- Pramod, P. (1995). Ecological studies of bird communities in Silent Valley and neighbouring forests. PhD hTesis, University of Calicut.
- Raj, P.A., A.D. Velankar & P. Pramod (2023). Diversity and distribution of birds in the Bharathapuzha River Basin, Kerala, India. *Journal of Threatened Taxa* 15(11): 24169–24183. https://doi.org/10.11609/ jott.8573.15.11.24169-24183
- Raj, P.N. & P.A. Azeez (2010). Land use and land cover changes in a tropical river basin: a case from Bharathapuzha River basin, southern India. *Journal of Geographic Information System* 2(4): 185–193. https://doi.org/10.4236/jgis.2010.24026
- Raman, T.R.S. (2006). Effects of habitat structure and adjacent habitats on birds in tropical rainforest fragments and shaded plantations in the Western Ghats, India. *Biodiversity and Conservation* 15: 1577– 1607. https://doi.org/10.1007/s10531-005-2352-5
- Raman, T.R.S. & R. Sukumar (2002). Responses of tropical rainforest birds to abandoned plantations, edges and logged forest in the Western Ghats, India. Animal Conservation 5: 201–216. https://doi.

## Avífaunal assemblage patterns ín Bharathapuzha Ríver Basín

### org/10.1017/S1367943002002251

- Raman, T.R.S. & D. Mudappa (2003). Bridging the gap: sharing responsibility for ecological restoration and wildlife conservation on private lands in the Western Ghats. *Social Change* 33: 129–141. https://doi.org/10.1177/004908570303300309
- Rendón, M.A., A.J. Green, E. Aguilera & P. Almaraz (2008). Status, distribution and long-term changes in the waterbird community wintering in Doñana, southwest Spain. *Biological Conservation* 141(5): 1371–1388. https://doi.org/10.1016/j.biocon.2008.03.006
- Reynolds, R.T., J.M. Scott & R.A. Nussbaum (1980). A variable circularplot method for estimating bird numbers. *The Condor* 82(3): 309– 313.
- Runge, C.A., J.E.M. Watson, S.H.M. Butchart, J.O. Hanson, H.P. Possingham & R.A. Fuller (2015). Protected areas and global conservation of migratory birds. *Science* 350: 1255–1258. https:// doi.org/10.1126/science.aac9180
- Schroeder, P.J. & D.G. Jenkins (2018). How robust are popular beta diversity indices to sampling error? *Ecosphere* 9(2): e02100. https:// doi.org/10.1002/ecs2.2100
- Strahler, A.N. (1964). Quantitative Geomorphology of Drainage Basin and Channel Networks, pp. 439–476. In: Chow, V.T. (ed.). Handbook of Applied Hydrology. McGraw Hill Book Company, New York.
- Suárez-Seoane, S., P.E. Osborne & J. Alonso (2002). Large-scale habitat selection by agricultural steppe birds in Spain: identifying species-

habitat responses using generalized additive models. *Journal of Applied Ecology* 39(5): 755–771. https://doi.org/10.1046/j.1365-2664.2002.00751.x

- Variar, A.S., N.R. Anoop, P.A. Vinayan, P.A. Ajayan, N.S. Sujin, A. Ali, P.K. Prasadan, M. K. Smija & S. Babu (2021). Resident birds show different patterns in species composition and functional diversity in differently managed coffee plantations in the Western Ghats, India. *Ornithological Science* 20(2): 185–199. https://doi.org/10.2326/ osj.20.185
- Waide, R.B., M.R. Willig, C.F. Steiner, G. Mittelbach, L. Gough, S. Dodson, I. Dodson, G.P. Juday & R. Parmenter (1999). The relationship between productivity and species richness. *Annual review of Ecology and Systematics* 30(1): 257–300. https://doi. org/10.1146/annurev.ecolsys.30.1.257
- White, J.G., M.J. Antos, J.A. Fitzsimons & G.C. Palmer (2005). Nonuniform bird assemblages in urban environments: the influence of streetscape vegetation. *Landscape and urban planning* 71(2–4): 123–135. https://doi.org/10.1016/j.landurbplan.2004.02.006
- Wickham, H. (2016). GGPLOT2: Elegant Graphics for Data Analysis. Springer-Verlag New York, 182 pp.
- Yang, X., Z. Duan, S. Li, C. Zhang, M. Qu, G. Hua & D. Yu (2022). Factors driving the abundance of wintering waterbirds in coastal areas of Guangdong Province. *Frontiers in Ecology and Evolution* 9. 808105. https://doi.org/10.3389/fevo.2021.808105



- Mr. Jatishwor Singh Irungbam, Biology Centre CAS, Branišovská, Czech Republic.
- Dr. Ian J. Kitching, Natural History Museum, Cromwell Road, Uk
- Dr. George Mathew, Kerala Forest Research Institute, Peechi, India Dr. John Noyes, Natural History Museum, London, UK
- Dr. Albert G. Orr, Griffith University, Nathan, Australia
- Dr. Sameer Padhye, Katholieke Universiteit Leuven, Belgium
- Dr. Nancy van der Poorten, Toronto, Canada
- Dr. Kareen Schnabel, NIWA, Wellington, New Zealand
- Dr. R.M. Sharma, (Retd.) Scientist, Zoological Survey of India, Pune, India
- Dr. Manju Siliwal, WILD, Coimbatore, Tamil Nadu, India
- Dr. G.P. Sinha, Botanical Survey of India, Allahabad, India
- Dr. K.A. Subramanian, Zoological Survey of India, New Alipore, Kolkata, India Dr. P.M. Sureshan, Zoological Survey of India, Kozhikode, Kerala, India
- Dr. R. Varatharajan, Manipur University, Imphal, Manipur, India
- Dr. Eduard Vives, Museu de Ciències Naturals de Barcelona, Terrassa, Spain
- Dr. James Young, Hong Kong Lepidopterists' Society, Hong Kong
- Dr. R. Sundararaj, Institute of Wood Science & Technology, Bengaluru, India
- Dr. M. Nithyanandan, Environmental Department, La Ala Al Kuwait Real Estate. Co. K.S.C.,
- Kuwait Dr. Himender Bharti, Punjabi University, Punjab, India
- Mr. Purnendu Roy, London, UK
- Dr. Saito Motoki, The Butterfly Society of Japan, Tokyo, Japan
- Dr. Sanjay Sondhi, TITLI TRUST, Kalpavriksh, Dehradun, India
- Dr. Nguyen Thi Phuong Lien, Vietnam Academy of Science and Technology, Hanoi, Vietnam
- Dr. Nitin Kulkarni, Tropical Research Institute, Jabalpur, India
- Dr. Robin Wen Jiang Ngiam, National Parks Board, Singapore
- Dr. Lional Monod, Natural History Museum of Geneva, Genève, Switzerland.
- Dr. Asheesh Shivam, Nehru Gram Bharti University, Allahabad, India
- Dr. Rosana Moreira da Rocha, Universidade Federal do Paraná, Curitiba, Brasil Dr. Kurt R. Arnold, North Dakota State University, Saxony, Germany
- Dr. James M. Carpenter, American Museum of Natural History, New York, USA
- Dr. David M. Claborn, Missouri State University, Springfield, USA
- Dr. Kareen Schnabel, Marine Biologist, Wellington, New Zealand
- Dr. Amazonas Chagas Júnior, Universidade Federal de Mato Grosso, Cuiabá, Brasil
- Mr. Monsoon Jyoti Gogoi, Assam University, Silchar, Assam, India
- Dr. Heo Chong Chin, Universiti Teknologi MARA (UiTM), Selangor, Malaysia
- Dr. R.J. Shiel, University of Adelaide, SA 5005, Australia
- Dr. Siddharth Kulkarni, The George Washington University, Washington, USA
- Dr. Priyadarsanan Dharma Rajan, ATREE, Bengaluru, India
- Dr. Phil Alderslade, CSIRO Marine And Atmospheric Research, Hobart, Australia
- Dr. John E.N. Veron, Coral Reef Research, Townsville, Australia
- Dr. Daniel Whitmore, State Museum of Natural History Stuttgart, Rosenstein, Germany.
- Dr. Yu-Feng Hsu, National Taiwan Normal University, Taipei City, Taiwan
- Dr. Keith V. Wolfe, Antioch, California, USA Dr. Siddharth Kulkarni, The Hormiga Lab, The George Washington University, Washington,
- D.C., USA
- Dr. Tomas Ditrich, Faculty of Education, University of South Bohemia in Ceske Budejovice, Czech Republic
- Dr. Mihaly Foldvari, Natural History Museum, University of Oslo, Norway
- Dr. V.P. Uniyal, Wildlife Institute of India, Dehradun, Uttarakhand 248001, India
- Dr. John T.D. Caleb, Zoological Survey of India, Kolkata, West Bengal, India
- Dr. Priyadarsanan Dharma Rajan, Ashoka Trust for Research in Ecology and the Environment (ATREE), Royal Enclave, Bangalore, Karnataka, India

### Fishes

- Dr. Neelesh Dahanukar, IISER, Pune, Maharashtra, India
- Dr. Topiltzin Contreras MacBeath, Universidad Autónoma del estado de Morelos, México
- Dr. Heok Hee Ng, National University of Singapore, Science Drive, Singapore
- Dr. Rajeev Raghavan, St. Albert's College, Kochi, Kerala, India
- Dr. Robert D. Sluka, Chiltern Gateway Project, A Rocha UK, Southall, Middlesex, UK
- Dr. E. Vivekanandan, Central Marine Fisheries Research Institute, Chennai, India
- Dr. Davor Zanella, University of Zagreb, Zagreb, Croatia
- Dr. A. Biju Kumar, University of Kerala, Thiruvananthapuram, Kerala, India Dr. Akhilesh K.V., ICAR-Central Marine Fisheries Research Institute, Mumbai Research
- Centre, Mumbai, Maharashtra, India
- Dr. J.A. Johnson, Wildlife Institute of India, Dehradun, Uttarakhand, India
- Dr. R. Ravinesh, Gujarat Institute of Desert Ecology, Gujarat, India

### Amphibians

Dr. Sushil K. Dutta, Indian Institute of Science, Bengaluru, Karnataka, India Dr. Annemarie Ohler, Muséum national d'Histoire naturelle, Paris, France

### Reptiles

- Dr. Gernot Vogel, Heidelberg, Germany
- Dr. Raju Vyas, Vadodara, Gujarat, India
- Dr. Pritpal S. Soorae, Environment Agency, Abu Dubai, UAE.
- Prof. Dr. Wayne J. Fuller, Near East University, Mersin, Turkey Prof. Chandrashekher U. Rivonker, Goa University, Taleigao Plateau, Goa. India
- Dr. S.R. Ganesh, Chennai Snake Park, Chennai, Tamil Nadu, India

Dr. Himansu Sekhar Das, Terrestrial & Marine Biodiversity, Abu Dhabi, UAE

------

Journal of Threatened Taxa is indexed/abstracted in Bibliography of Systematic Mycology, Biological Abstracts, BIOSIS Previews, CAB Abstracts, EBSCO, Google Scholar, Index Copernicus, Index Fungorum, JournalSeek, National Academy of Agricultural Sciences, NewJour, OCLC WorldCat, SCOPUS, Stanford University Libraries, Virtual Library of Biology, Zoological Records.

### NAAS rating (India) 5.64

- Birds
- Dr. Hem Sagar Baral, Charles Sturt University, NSW Australia Mr. H. Byju, Coimbatore, Tamil Nadu, India Dr. Chris Bowden, Royal Society for the Protection of Birds, Sandy, UK
- Dr. Priya Davidar, Pondicherry University, Kalapet, Puducherry, India
- Dr. J.W. Duckworth, IUCN SSC, Bath, UK
- Dr. Rajah Jayapal, SACON, Coimbatore, Tamil Nadu, India Dr. Rajiv S. Kalsi, M.L.N. College, Yamuna Nagar, Haryana, India
- Dr. V. Santharam, Rishi Valley Education Centre, Chittoor Dt., Andhra Pradesh, India
- Dr. S. Balachandran, Bombay Natural History Society, Mumbai, India
- Mr. J. Praveen, Bengaluru, India
- Dr. C. Srinivasulu, Osmania University, Hyderabad, India
- Dr. K.S. Gopi Sundar, International Crane Foundation, Baraboo, USA
- Dr. Gombobaatar Sundev, Professor of Ornithology, Ulaanbaatar, Mongolia
- Prof. Reuven Yosef, International Birding & Research Centre, Eilat, Israel
- Dr. Taej Mundkur, Wetlands International, Wageningen, The Netherlands
- Dr. Carol Inskipp, Bishop Auckland Co., Durham, UK
- Dr. Tim Inskipp, Bishop Auckland Co., Durham, UK Dr. V. Gokula, National College, Tiruchirappalli, Tamil Nadu, India
- Dr. Arkady Lelej, Russian Academy of Sciences, Vladivostok, Russia
- Dr. Simon Dowell, Science Director, Chester Zoo, UK
- Dr. Mário Gabriel Santiago dos Santos, Universidade de Trás-os-Montes e Alto Douro, Quinta de Prados, Vila Real, Portugal
- Dr. Grant Connette, Smithsonian Institution, Royal, VA, USA
- Dr. P.A. Azeez, Coimbatore, Tamil Nadu, India

### Mammals

- Dr. Giovanni Amori, CNR Institute of Ecosystem Studies, Rome, Italy
- Dr. Anwaruddin Chowdhury, Guwahati, India
- Dr. David Mallon, Zoological Society of London, UK
- Dr. Shomita Mukherjee, SACON, Coimbatore, Tamil Nadu, India Dr. Angie Appel, Wild Cat Network, Germany

Dr. Lala A.K. Singh, Bhubaneswar, Orissa, India

Dr. Paul Bates, Harison Institute, Kent, UK

Altobello", Rome, Italy

**Other Disciplines** 

Delhi, India

Reviewers 2020-2022

The Managing Editor, JoTT,

Tamil Nadu 641006, India ravi@threatenedtaxa.org

Dr. Mewa Singh, Mysore University, Mysore, India Dr. Paul Racey, University of Exeter, Devon, UK

Dr. Nishith Dharaiya, HNG University, Patan, Gujarat, India

Dr. Dan Challender, University of Kent, Canterbury, UK

- Dr. P.O. Nameer, Kerala Agricultural University, Thrissur, Kerala, India Dr. Ian Redmond, UNEP Convention on Migratory Species, Lansdown, UK

Dr. Honnavalli N. Kumara, SACON, Anaikatty P.O., Coimbatore, Tamil Nadu, India

Dr. Justus Joshua, Green Future Foundation, Tiruchirapalli, Tamil Nadu, India

Dr. Jim Sanderson, Small Wild Cat Conservation Foundation, Hartford, USA

Dr. David Mallon, Manchester Metropolitan University, Derbyshire, UK

Dr. Brian L. Cypher, California State University-Stanislaus, Bakersfield, CA

Dr. Hemanta Kafley, Wildlife Sciences, Tarleton State University, Texas, USA

Dr. Mandar S. Paingankar, University of Pune, Pune, Maharashtra, India (Molecular)

Dr. Jack Tordoff, Critical Ecosystem Partnership Fund, Arlington, USA (Communities)

Dr. Rayanna Hellem Santos Bezerra, Universidade Federal de Sergipe, São Cristóvão, Brazil Dr. Jamie R. Wood, Landcare Research, Canterbury, New Zealand Dr. Wendy Collinson-Jonker, Endangered Wildlife Trust, Gauteng, South Africa

Dr. L.D. Singla, Guru Angad Dev Veterinary and Animal Sciences University, Ludhiana, India

Dr. S.S. Talmale, Zoological Survey of India, Pune, Maharashtra, India Prof. Karan Bahadur Shah, Budhanilakantha Municipality, Kathmandu, Nepal Dr. Susan Cheyne, Borneo Nature Foundation International, Palangkaraja, Indonesia

Dr. Aniruddha Belsare, Columbia MO 65203, USA (Veterinary)

Dr. Ulrike Streicher, University of Oregon, Eugene, USA (Veterinary)

Dr. Hari Balasubramanian, EcoAdvisors, Nova Scotia, Canada (Communities)

Dr. Rajeshkumar G. Jani, Anand Agricultural University, Anand, Gujarat, India Dr. O.N. Tiwari, Senior Scientist, ICAR-Indian Agricultural Research Institute (IARI), New

Dr. Rupika S. Rajakaruna, University of Peradeniya, Peradeniya, Sri Lanka Dr. Bahar Baviskar, Wild-CER, Nagpur, Maharashtra 440013, India

Due to pausity of space, the list of reviewers for 2020-2022 is available online.

The opinions expressed by the authors do not reflect the views of the

boundaries shown in the maps by the authors.

Print copies of the Journal are available at cost. Write to:

c/o Wildlife Information Liaison Development Society,

43/2 Varadarajulu Nagar, 5th Street West, Ganapathy, Coimbatore,

Journal of Threatened Taxa, Wildlife Information Liaison Development Society, Zoo Outreach Organization, or any of the partners. The journal, the publisher, the host, and the partners are not responsible for the accuracy of the political

Dr. H. Raghuram, The American College, Madurai, Tamil Nadu, India

Dr. Spartaco Gippoliti, Socio Onorario Società Italiana per la Storia della Fauna "Giuseppe

Dr. Heidi S. Riddle, Riddle's Elephant and Wildlife Sanctuary, Arkansas, USA Dr. Karin Schwartz, George Mason University, Fairfax, Virginia.





The Journal of Threatened Taxa (JoTT) is dedicated to building evidence for conservation globally by publishing peer-reviewed articles online every month at a reasonably rapid rate at www.threatenedtaxa.org. All articles published in JoTT are registered under Creative Commons Attribution 4.0 International License unless otherwise mentioned. JoTT allows allows unrestricted use, reproduction, and distribution of articles in any medium by providing adequate credit to the author(s) and the source of publication.

## ISSN 0974-7907 (Online) | ISSN 0974-7893 (Print)

## February 2024 | Vol. 16 | No. 2 | Pages: 24615–24818 Date of Publication: 26 February 2024 (Online & Print) DOI: 10.11609/jott.2024.16.2.24615-24818

## www.threatenedtaxa.org

## Articles

Unearthing calf burials among Asian Elephants *Elephas maximus* Linnaeus, 1758 (Mammalia: Proboscidea: Elephantidae) in northern Bengal, India

- Parveen Kaswan & Akashdeep Roy, Pp. 24615-24629

Coexistence of Indian Pangolin *Manis crassicaudata* (Geoffroy, 1803) (Mammalia: Pholidota: Manidae) and Indian Crested Porcupine *Hystrix indica* (Kerr, 1792) (Mammalia: Rodentia: Hystricidae) in Purulia District, West Bengal, India

- Debosmita Sikdar, Shwetadri Bhandari & Sanjay Paira, Pp. 24630-24645

Avifaunal assemblage patterns in Bharathapuzha River Basin, Kerala, India

 Pazhayattuparambil Narayanan Anoop Raj, Avadhoot Dilip Velankar & Padmanabhan Pramod, Pp. 24646–24657

**Desmids of Brahmaputra valley, a major southern Asian river basin** – Soumin Nath & Partha Pratim Baruah, Pp. 24658–24693

## Communications

Distribution status and roost characteristics of Indian Flying Fox *Pteropus medius* Temminck, 1825 (Mammalia: Chiroptera: Pteropodidae) in Kurukshetra district, Haryana, India – Ritu Devi & Parmesh Kumar, Pp. 24694–24706

# Avifauna of four protected areas of Terai-Arc Landscape, India: significant records and a checklist of species

– Shariq Safi, Tanveer Ahmed, Junid Nazeer Shah, Meraj Anwar & Kamlesh K. Maurya, Pp. 24707–24729

Monitoring observations of the southernmost breeding population of Long-billed Vultures *Gyps indicus* (Scopoli, 1786) (Aves: Acciptriformes: Accipitridae) in the Nilgiri Biosphere Reserve, India

– S. Manigandan, H. Byju & P. Kannan, Pp. 24730–24736

Observations on Indian Skimmer *Rynchops albicollis* Swainson, 1838 (Aves: Charadriiformes: Laridae) breeding colonies in Middle Ganges stretch, India

Kumar Ankit, Mujahid Ahamad, Vivek Ranjan, Sanjay Kumar, Syed Ainul Hussain & Govindan Veeraswami Gopi, Pp. 24737–24745

## Avifaunal diversity in urban greenspaces within Cotabato city, Mindanao Island, Philippines

– Joan Rhea Mae L. Baes, Peter Jan D. de Vera, John Paul A. Catipay, Marian Dara T. Tagoon & Elsa May Delima-Baron, Pp. 24746–24751

Waterbird count at Narathali waterbody, Buxa Tiger Reserve in northern Bengal for a decade (2009–2019) with a note on raptors – Sachin Ranade & Soumya Sundar Chakraborty, Pp. 24752–24759 First confirmed reproduction by a translocated female Siamese Crocodile Crocodylus siamensis (Crocodylidae: Crocodilia) with observations of nest attendance and nest-associated fauna – Steven G. Platt, Sounantha Boutxakittilath, Oudomxay Thongsavath, Samuel C. Leslie, Lonnie D. McCaskill, Randeep Singh & Thomas R. Rainwater, Pp. 24760–24768

Erode Ground Gecko *Cyrtodactylus speciosus* (Beddome, 1870) (Squamata: Gekkonidae) from peri-urban common-lands of Coimbatore, India, with comments on habitat associations – S.R. Ganesh, N.A. Swaathi & Usha Ravindra, Pp. 24769–24774

Assessment of diversity of Odonata fauna in selected sites of Purba Barddhaman district, West Bengal, India – Sulagna Mukherjee & Rabindranath Mandal, Pp. 24775–24785

A preliminary assessment of butterfly diversity from Mekhliganj town, Cooch Behar District, West Bengal, India – Abhirup Saha, Prapti Das & Dhiraj Saha, Pp. 24786–24794

Utilization of *Afzelia africana* Sm. ex Pers. (Magnoliopsida: Fabales: Fabaceae) in Nigeria and its implications for conservation – Samuel Oloruntoba Bamigboye, Muhali Olaide Jimoh, Falilat Abeni Lawal, Zainab Temitope Osiyemi, Charles Petrus Laubscher & Learnmore Kambizi, Pp. 24795–24803

## **Short Communications**

Gastrointestinal parasites of the Indian Flying Fox Pteropus medius in Nagpur City: a seasonal study through faecal sample analysis – Ruchika R. Sangale & Priya Gawande, Pp. 24804–24806

Plagiochila javanica (Sw.) Nees & Mont. (Marchantiophyta:
Plagiochilaceae) rediscovered from the Western Ghats after 180 years
– M.S. Sajitha, C.N. Manju, B. Mufeed, K.P. Rajesh & K.K. Rawat, Pp. 24807–24811

A new record of genus *Synedrus* Graham, 1956 with description of male of *Synedrus kasparyani* Tselikh, 2013 from India – Mubashir Rashid & Arvind Kumar, Pp. 24812–24815

## Note

Hunteria zeylanica (Retz.) Gardner ex Thwaites (Magnoliopsida: Gentianales: Apocyanaceae)—new addition and first genus record to the flora of Karnataka

- G. Ramachandra Rao, Pp. 24816-24818

## **Publisher & Host**



**Threatened Taxa**