

The Journal of Threatened Taxa (JoTT) is dedicated to building evidence for conservation globally by publishing peer-reviewed articles online every month at a reasonably rapid rate at www.threatenedtaxa.org. All articles published in JoTT are registered under Creative Commons Attribution 4.0 International License unless otherwise mentioned. JoTT allows unrestricted use, reproduction, and distribution of articles in any medium by providing adequate credit to the author(s) and the source of publication.

Journal of Threatened Taxa

Building evidence for conservation globally

www.threatenedtaxa.org ISSN 0974-7907 (Online) | ISSN 0974-7893 (Print)

COMMUNICATION

A RAPID ASSESSMENT OF WATERBIRDS AND THE MANGROVE STATUS IN THE MENABE ANTIMENA PROTECTED AREA, MADAGASCAR

Christoph Zöckler, Solofo Ndrina Razanamaheninina & Matthias Markolf

26 March 2021 | Vol. 13 | No. 3 | Pages: 17895–17905 DOI: 10.11609/jott.6662.13.3.17895-17905





For Focus, Scope, Aims, Policies, and Guidelines visit https://threatenedtaxa.org/index.php/JoTT/about/editorialPolicies#custom-0 For Article Submission Guidelines, visit https://threatenedtaxa.org/index.php/JoTT/about/submissions#onlineSubmissions For Policies against Scientific Misconduct, visit https://threatenedtaxa.org/index.php/JoTT/about/editorialPolicies#custom-2 For reprints, contact <ravi@threatenedtaxa.org>

The opinions expressed by the authors do not reflect the views of the Journal of Threatened Taxa, Wildlife Information Liaison Development Society, Zoo Outreach Organization, or any of the partners. The journal, the publisher, the host, and the partners are not responsible for the accuracy of the political boundaries shown in the maps by the authors.

Publisher & Host



Member



Journal of Threatened Taxa | www.threatenedtaxa.org | 26 March 2021 | 13(3): 17895–17905

ISSN 0974-7907 (Online) | ISSN 0974-7893 (Print)

https://doi.org/10.11609/jott.6662.13.3.17895-17905

#6662 | Received 10 September 2020 | Final received 02 November 2020 | Finally accepted 24 February 2021



Christoph Zöckler ¹, Solofo Ndrina Razanamaheninina ²

¹ Manfred-Hermsen Foundation, Goebenstraße 1, 28209 Bremen, Germany.
² University of Antananarivo, BP 566 Antananarivo, 101, Madagascar.
^{2,3} Chances for Nature e.V., Brauweg 9a 37073 Göttingen, Germany.
³ German Primate Center (DPZ), Kellnerweg 4, 37077 Göttingen, Germany.
³ University of Göttingen, Kellnerweg 6, 37077 Göttingen, Germany.
¹ Christoph.zoeckler@m-h-s.org, ²rsn@chancesfornature.org, ³ mmarkolf@chancesfornature.org (corresponding author)

Abstract: Mangroves are of great ecological importance that provide multiple ecosystem services, shelter, and habitat for many threatened waterbird species. The mangroves of the Menabe Antimena Protected Area (MANAP) in western Madagascar are among the most extensive remaining on the island. The remaining dryland forests of the MANAP have been subjected to immense deforestation in recent years. Although remote sensing studies indicate that the mangrove forest loss is considerably lower than the dryland forest loss, little is known about the mangroves' degradation status. Furthermore, detailed information on bird diversity and numbers is scattered, and previous surveys focused on northern parts of the MANAP, recently designated as the Wetlands of the Tsiribihina RAMSAR site. This study aims to assess bird diversity and abundance, as well as the status of mangroves in the MANAP. We conducted a rapid survey using direct observations at three sites along the coastal regions of the MANAP from 24 Sep–2 Oct 2019. We recorded 71 species of birds in the mangroves and coastal wetlands. High numbers of individuals were counted for several species. Numbers of the Madagascar Plover *Charadrius thoracicus* and the Madagascar Teal *Anas bernieri* fulfill criteria for important bird areas at single survey sites and the site is likely to be of importance for Madagascar Sacred Ibis *Threskiornis bernieri*; these three species are all globally threatened. Mangrove degradation is still limited, but numerous threats to mangroves are present. Our results highlight the importance of the mangroves of the MANAP for several endemic bird species in Madagascar. We provide recommendations for conservation management and future research.

Keywords: Mangrove quality, Madagascar Heron, Madagascar Plover, Madagascar Sacred Ibis, Madagascar Teal.

Résumé: Les mangroves sont d'une grande importance écologique et fournissent de multiples services écosystémiques, un abri et un habitat pour de nombreuses espèces d'oiseaux d'eau menacées. Les mangroves de l'Aire Protégée de Menabe Antimena (APMA) dans l'ouest de Madagascar sont parmi les plus étendues qui subsistent sur l'île. Les forêts sèches restantes de l'APMA ont été soumises à une immense déforestation ces dernières années. Bien que les études de télédétection indiquent que la perte de la forêt de mangrove est considérablement plus faible que celle de la forêt sèche, on sait peu de choses sur l'état de dégradation des mangroves. En outre, les informations détaillées sur la diversité et le nombre d'oiseaux sont éparses, et les enquêtes précédentes se sont concentrées sur les parties nord de l'APMA, récemment désignées comme les zones humides du site RAMSAR de Tsiribihina. Cette étude vise à évaluer la diversité et l'abondance des oiseaux, ainsi que l'état des mangroves dans le APMA. Nous avons mené une enquête rapide en utilisant des observations directes sur trois sites le long des régions côtières. Des nombres élevés d'individus ont été comptés pour plusieurs espèces. Les nombres de Pluvier de Madagascar Charadrius thoracicus et de Sarcelle de Madagascar Anas bernieri remplissent les critères des zones importantes pour les oiseaux sur des sites d'enquête uniques et le site est susceptible d'être important pour l'Ibis sacré de Madagascar Threskiornis bernieri ; ces trois espèces sont toutes menacées au niveau mondial. La dégradation de la mangrove est encore limitée, mais de nombreuses menaces pèsent sur les mangroves. Nos résultas soulignent l'importance des mangroves de l'APMA pour plusieurs espèces.

Editor: Anonymity requested.

Date of publication: 26 March 2021 (online & print)

PLATINUM OPEN ACCESS

(cc)

Citation: Zöckler, C., S.N. Razanamaheninina & M. Markolf (2021). A rapid assessment of waterbirds and the mangrove status in the Menabe Antimena Protected Area, Madagascar. *Journal of Threatened Taxa* 13(3): 17895–17905. https://doi.org/10.11609/jott.6662.13.3.17895-17905

Copyright: © Zöckler et al. 2021. Creative Commons Attribution 4.0 International License. JoTT allows unrestricted use, reproduction, and distribution of this article in any medium by providing adequate credit to the author(s) and the source of publication.

Funding: Manfred Hermsen Stiftung; Stiftung Artenschutz; Chances for Nature.

Competing interests: The authors declare no competing interests.

For Author details, Author contribution & Acknowledgements see end of this article.





unfred ermsen iftung



17895

INTRODUCTION

Mangroves are among the most productive ecosystems on Earth (Clausen et al. 2010) and of great ecological importance (Carugati et al. 2018). While supporting high floral and faunal diversity, mangroves also provide essential products to humans, such as food, fuel, and various construction materials (Rasolofo 1997; Baba et al. 2013). Additionally, mangroves and its adjacent mudflats provide essential services to human coastal populations like water filtration, protection from storms, and coastal erosion (Jones et al. 2016). Finally, mangroves and mudflats contribute significantly to climate change mitigation via sequestering massive amounts of CO₂ (Sanderman et al. 2018). Despite their ecological importance, mangroves are subjected to various human pressures, and large areas of mangroves are converted to agricultural farmland or are overexploited for marine and forestry products. It is estimated that more than 35% of the world's mangroves have been lost since 2000 (Carugati et al. 2018).

Madagascar has approximately 2% of the world's mangroves and this represents the second largest extent of mangroves of any country in the western Indian Ocean (Shapiro et al. 2019). Most of Madagascar's mangroves are located along the western coast of the island. One of the most significant remaining mangrove areas is in the Menabe Antimena Protected Area (MANAP), covering approximately 13,000ha (Goodman et al. 2018). The MANAP is a protected area under IUCN category V (harmonious landscape). The dry forests of the MANAP have been subjected to drastic deforestation in recent years (Zinner et al. 2014; Hudson et al. 2019), and protection measures of dry forests are so far mostly ineffective. According to analysis of data on globalforestwatch.org, more than 65,000ha have been lost since 2001 (Global Forest Watch 2014; Zinner et al. 2014; Hudson et al. 2019), with annual deforestation rates up to 10%. Compared to dryland forest, mangrove loss in Madagascar seems to be considerably lower (around 2.4% from 2006 to 2016 in MANAP; Goodman et al. 2018) based on nationwide GIS analysis of mangrove dynamics using remote sensing imagery (Jones et al. 2016). The same study, however, indicates that the loss of mangrove forest within the Tsiribihina Manambolo Delta (which includes similar habitat to the north, net loss of 12,612ha, 38.4%) from 1990 to 2010 is one of the largest in Madagascar. Although such GIS-based studies are of considerable importance to mangrove mapping and conservation, remote sensing does not fully allow the assessment of mangrove degradation as it cannot

distinguish specifically between naturally open-canopy mangrove areas and highly degraded areas (Hamilton & Casey 2016; Jones et al. 2016). Field-based surveys to assess threats and mangrove degradation or quality are, therefore, essential and contribute to a better understanding of mangrove dynamics and support conservation management decisions.

The mangroves and mudflats of the MANAP are an important refuge for numerous species (Goodman et al. 2018), including iconic and threatened species such as Madagascar Sacred Ibis Threskiornis bernieri, Madagascar Heron Ardea humbloti, Madagascar Teal Anas bernieri, and Madagascar Plover Charadrius thoracicus. Due to this diversity, parts of the mangroves of the MANAP are also declared as Important Bird Area (IBA), 'Wetlands of the Tsiribihina delta and upper Tsiribihina River' (WTDUTR) (BirdLife International 2020a), and have recently been designated as a Ramsar site 'Mangroves de Tsiribihina' (MdT) (Image 1). The MANAP includes a second RAMSAR site, the 'Wetlands of Bedo' or 'Lac Bedo'. The site is located in the centre of the Menabe region only a few kilometres from the coastline and represents an important site for animals, specifically for birds and fish.

In general, reliable data on bird distribution and abundance are rare for bird species in centralwestern Madagascar and are often based on patchy observations collected infrequently by different scientists, tourists or hunters (Young et al. 2014). Therefore, it is of great importance to regularly update numbers on the diversity and abundance of bird taxa.

Given the ecological importance of mangroves and the increased human pressure seen in recent years in the MANAP, our study aimed to quantify waterbird populations, mangrove condition, and threats to mangrove habitat and waterbird species within the protected area in order to contribute to future conservation management.

MATERIALS AND METHODS

Three distinct coastal wetlands (all consisting of mangroves and mudflats) were visited and surveyed (see Image 1) within the MANAP from 24 September–2 October 2019. The three sites were chosen to represent approximately the whole range of mangroves in the MANAP. Image 1 depicts bird records during the survey in September 2019. Site 1 Tsangajoly (Baie de Borongeny and Namangoa, lat. -19.830528, lon. 44.501139) is also part of the MdT Ramsar site and Important Bird Area

Zöckler et al.

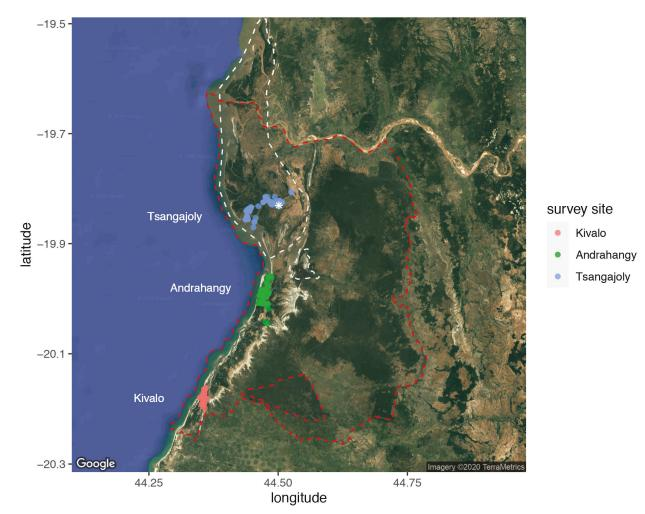


Image 1. Bird survey GPS points and three main observation areas: white dotted lines—Ramsar site boundaries (northern area= Wetlands of Tsiribihina, southern area= Lac Bedo south) | red-dotted line—boundary of Menabe Antimena Protected Area | *—Lodge de la Saline, each point can also represent multiple species of birds.

WDTUTR. This site has been surveyed for birds relatively recently (www.Ramsar.org) along with its designation as a Ramsar site. Surveys in Tsangajoly were started from the Lodge de la Saline, an abandoned shrimp farm that has been modified into an ecolodge with fantastic birdwatching opportunities. Given time constraints and relatively recent data for birds, we only focused on the southern third of the approximately 47,000 ha area. Site 2, Andrahangy (lat. -19.971611, lon. 44.466000), is south of the Tsiribihina delta and does not belong to the Ramsar site MdT. Site 3, Kivalo (lat. -20.208056, lon. 44.331361), is the most southern site visited within the MANAP.

Each area was surveyed using either a motorboat (site 1) or local dugout canoes (site 2 & 3). Observed birds were identified to the species level following Hawkins et al. (2015) and counted using binoculars. Several stops were conducted on mudflats or the shoreline to count large aggregations of waterbirds using a zoom telescope. Local fishermen were additionally interviewed for the presence and absence of certain key species and threats on an ad libitum basis.

Occurrence and abundance of waterbirds was compared and discussed in relation to relevant Ramsar criteria. The Ramsar Convention on Wetlands, signed in Ramsar, Iran, in 1971, provides nine criteria to use in the assessment and designation of Wetlands of International Importance. The Ramsar Criteria relevant to the assessment of the importance of the mangroves of the MANAP for waterbirds are as follows:

Criterion 2: A wetland should be considered internationally important if it supports Vulnerable, Endangered, or Critically Endangered species or threatened ecological communities.

Criterion 4: A wetland should be considered internationally important if it supports plant and/or

animal species at a critical stage in their life cycles, or provides refuge during adverse conditions.

Criterion 5: A wetland should be considered internationally important if it regularly supports 20,000 or more waterbirds.

Criterion 6: A wetland should be considered internationally important if it regularly supports 1% of the individuals in a population of one species or subspecies of waterbird.

The Ramsar convention came into force in Madagascar in 1999. Since then, Madagascar has designated an area of 2,147,911ha as wetlands of international importance.

Mangrove quality was assessed using a rapid assessment tool developed using a freely available custom-made application of the kobo toolbox (www. kobotoolbox.org). A detailed description of the method can be found in Zöckler et al. (2021). In short, the scale ranges from 1 (low quality) to 6 (high quality). Each level considers different aspects of mangrove degradation, such as shape, height, diameter at breast height (DBH) of remaining mangroves as well presence/absence of logging and percentage of light to floor. Bird occurrences and mangrove quality data were collected using a custom-made application (Android Open Data Kit/KoBo APP) using a smartphone. GPS precision was between 5 and 97 m with a mean of 26m. Maps and images were created using R version 3.5.3 (R Core Team 2019).

RESULTS

Bird diversity and abundance

We observed 71 species of birds (Annexe, Table 1). Of these, special attention was given to waterbirds and globally threatened species, some of which were found in high numbers at individual sites.

Globally threatened bird species

The survey revealed interesting new data points for several threatened species. Specifically, Andrahangy shows profound structural habitat variation, including lagoons, sandbanks, salt flats, and mudflats, interspersed into the mangroves. The area is likely to be very important for the Madagascar Plover *Charadrius thoracicus*. Both, the Madagascar Teal and the Madagascar Plover exceed the 1% Ramsar threshold at single sites, Tsangajoly and Andrahangy (see Table 1). Of the Madagascar Teal (Image 3) 30 individuals were observed at Tsangajoly (Image 4) and 26 Madagascar Plover (Image 5) at Andrahangy. Eight individuals of the Madagascar Heron were seen at Tsangajoly (Image 6 & 7). Furthermore, we did not observe the Madagascar Sacred Ibis *Threskiornis berneri* and the Madagascar Fish Eagle *Haliaeetus vociferoides* in either of the survey areas. Although we could not observe this Ibis during the survey, interviews with local communities consistently revealed Andrahangy as the location where the Madagascar Sacred Ibis was most observed recently.

Important waterbird observations

Although none of the other waterbird species were observed in numbers over 1% of the flyway population (Wetlands International 2012) Whimbrel, Grey Plover, and Curlew Sandpiper were recorded for Madagascar in comparatively large numbers (Safford & Hawkins 2013). Almost 2,000 Whimbrel and 600 Grey Plover were counted at Tsangajoly on 25 and 26 of September. The observation of 130 Bar-tailed Godwits on 25 September in Tsangajoly is exceptional and noteworthy. In the same area were large numbers of terns (both Common and Roseate Terns plus a few Lesser and Greater Crested Terns) of over 3,500 individuals on 26 September. Such high numbers were not observed at the same site the day before. It might be possible that these large gatherings coincide with certain tidal cycles and could be easily missed when surveying at different tides.

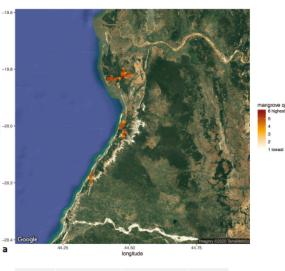
In Andrahangy, the most common waterbird was the Curlew Sandpiper with over 2,200 individuals. A more thorough survey of additional intermediary sites between the survey areas might yield much higher counts in numbers potentially significant for the flyway population beyond the 1% flyway threshold of 4,000 birds.

Mangrove quality

Image 2 shows the results of the three areas surveyed within the MANAP and the scale of the mangrove quality assessment ranging from 1–6. The average mangrove quality varies but ranges were still relatively high (Table 2) at all three sites, indicating an overall good quality of mangroves. Threats and losses, however, were identified and observed. The area around Tsangajoly appears least degraded. Some cutting by local people was observed at several sites, and browsing by cattle and goats on the edges impacts the mangroves' quality. In some cases, the mangroves have been heavily impacted and stunted by persistent browsing by livestock.

As well as being impacted by resource use of local communities, the mangroves at Tsangajoly were affected by the establishment of shrimp ponds by the company AQUAMEN; this led to the elimination of significant areas until shrimp production was abandoned in 2007 after a

atitude



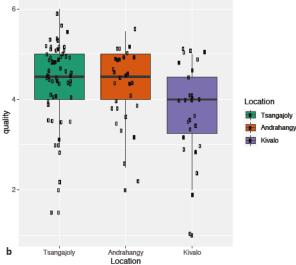


Image 2. a—survey sites for the mangrove quality/degradation assessment within the MANAP | b—visual comparison of mangrove quality among sites.

virus had infected all shrimps globally. The company created an eco-resort, Lodge de la Saline, which now offers fantastic birdwatching opportunities. The former shrimp ponds are now managed for waterbirds, and the owners have restored at least some of the areas where mangroves are recovering.

In Andrahangy and especially Kivalo, constant pressure from local people for construction wood and firewood has a visibly higher impact, resulting in a lower, but still reasonably high by national/global standards, average mangrove quality scores of 4.3 and 3.8, respectively, compared to 4.5 at Tsangajoly (see Table 1 and Image 2b). Details of the mangrove degradation assessment in the MANAP can be found in Zöckler et al. (2021).



Image 3. Madagascar Teal at Tsangajoly saline pond.



Image 4. Madagascar Teal and Lesser Flamingo at Tsangajoly saline pond.



Image 5. Madagascar Plover at Andrahangy.

Zöckler et al.

(H)

Table 1. Distribution and abundance of birds recorded in the mangroves and mudflats of the MANAP during the survey period 24 Sep-2 Oct 2019; water birds exceeding 1% are indicated in bold letters.

	Family	Species	Scientific Name	Tsangajoly	Andrahangy	Kivalo	Total
1	Anatidae	Madagascar Teal	Anas bernieri	30	2	0	32
2	Anatidae	Red-billed Teal	Anas erythrorhyncha	15	0	0	15
3	Anatidae	White-faced Whistling-duck	Dendrocygna viduata	300	0	1	301
4	Apodidae	Madagascar Swift	Cypsiurus parvus gracilis	0	4	0	4
5	Caprimulgidae	Madagascar Nightjar	Caprimulgus madagascariensis	0	2	0	2
6	Burhinidae	Madagascar Pratincole*	Glareola ocularis	0	0	6	6
7	Charadriidae	Madagascar Three-banded Plover*	Charadrius bifrontatus	0	0	1	1
8	Charadriidae	Common Ringed Plover	Charadrius hiaticula	70	26	12	108
9	Charadriidae	Greater Sandplover	Charadrius leschenaultii	10	45	30	85
10	Charadriidae	White-fronted Plover	Charadrius marginatus	1	10	19	30
11	Charadriidae	Lesser Sand-Plover	Charadrius mongolus	35	2	0	37
12	Charadriidae	Kittlitz's Plover	Charadrius pecuarius	0	0	12	12
13	Charadriidae	Madagascar Plover	Charadrius thoracicus	0	26	15	41
14	Charadriidae	Pacific Golden Plover	Pluvialis fulva	0	1	0	1
15	Charadriidae	Grey Plover	Pluvialis squatarola	600	80	2	682
16	Dromadidae	Crab-plover	Dromas ardeola	0	24	0	24
17	Recurvirostridae	Black-winged Stilt	Himantopus himantopus	120	0	2	122
18	Scolopacidae	Common Sandpiper	Actitis hypoleucos	20	20	40	80
19	Scolopacidae	Ruddy Turnstone	Arenaria interpres	10	10	12	32
20	Scolopacidae	Sanderling	Calidris alba	15	8	4	27
21	Scolopacidae	Curlew Sandpiper	Calidris ferruginea	170	2200	300	2670
22	Scolopacidae	Bar-tailed Godwit	Limosa lapponica	130	0	0	130
23	Scolopacidae	Whimbrel	Numenius phaeopus	1900	100	25	2025
24	Scolopacidae	Common Greenshank	Tringa nebularia	90	25	0	115
25	Scolopacidae	Terek Sandpiper	Xenus cinereus	158	21	9	188
26	Laridae	Grey-headed Gull	Chroicocephalus cirrocephalus	2	0	0	2
27	Sternidae	Caspian Tern	Hydroprogne caspia	41	0	0	41
28	Sternidae	Lesser Crested Tern	Sterna bengalensis	102	0	0	102
29	Sternidae	Greater Crested Tern	Sterna bergii	80	0	0	80
30	Sternidae	Common Tern	Sterna hirundo	3010	0	0	3010
31	Sternidae	Roseate Tern	Sterna roseata	436	0	0	436
32	Sternidae	Saunders's Tern	Sternula saunderi	0	1	3	4
33	Ardeidae	Great White Egret	Ardea alba	60	0	0	60
34	Ardeidae	Grey Heron	Ardea cinerea	6	1	0	7
35	Ardeidae	Madagascar Heron	Ardea humbloti	8	0	0	8
36	Ardeidae	Purple Heron	Ardea purpurea	1	0	0	1
37	Ardeidae	Striated Heron	Butorides striata	8	4	4	16
38	Ardeidae	Western Reef-egret	Egretta garzetta gularis	25	3	9	37
39	Ardeidae	Little Egret	Egretta gazetta dimorpha	60	4	5	69
40	Ciconiidae	African Openbill	Anastomus lamelligerus	0	0	2	2
41	Ciconiidae	Yellow-billed Stork	Mycteria ibis	1	0	0	1
42	Threskiornithidae	African Spoonbill	Platalea alba	6	0	0	6

Zöckler et al.

	Family	Species	Scientific Name	Tsangajoly	Andrahangy	Kivalo	Total
43	Threskiornithidae	Glossy Ibis	Plegadis falcinellus	0	2	0	2
44	Columbidae	Madagascar Turtle-dove	Nesoenas picturata	0	0	+	0
45	Columbidae	Madagascar Green-pigeon	Treron australis	0	0	7	7
46	Columbidae	Namaqua Dove	Oena capensis	+	0	0	+
47	Alcedinidae	Madagascar Kingfisher	Crythornis madagascariensis	2	7	4	13
48	Meropidae	Olive Bee-eater	Merops superciliosus	2	7	5	14
49	Upupidae	Madagascar Hoopoe	Upupa marginata	0	0	1	1
50	Cuculidae	Madagascar Coucal	Centropus toulou	1	0	8	9
51	Cuculidae	Red-capped Coua	Coua ruficeps	0	0	1	1
52	Acciptridae	Black Kite	Milvus migrans	+	+	0	0
53	Acciptridae	Madagascar Harrier-hawk	Poyboroides radiatus	3	2	2	7
54	Falconidae	Madagascar Kestrel	Falco newtoni	0	1	0	1
55	Rallidae	White-throated Rail	Dryolimnas curveri	1	2	8+	11+
56	Turnicidae	Madagascar Buttonquail	Turnix nigricollis	4	0	2	6
57	Acrocephalidae	Madagascar Swamp-warbler	Acrocephalus newtoni	+	+	0	0
58	Cisticolidae	Common Jery	Neomixis tenella	+	+	+	0
59	Dicruridae	Crested Drongo	Dicrurus forficatus	+	3	0	3
60	Nectariniidae	Souimanga Sunbird	Nectarina souimanga	0	4	2	6
61	Ploceidae	Madagascar Fody	Foudia madagascariensis	+	0	0	0
62	Ploceidae	Madagascar Mannikin	Lepidopygia nana	+	0	0	+
63	Pycnonotidae	Madagascar Bulbul	Hypsipetes madagascariensis	0	+	+	0
64	Turdidae	Madagascar Magpie-robin	Copsychus albospecularis	+	0	+	0
65	Vangidae	White-headed Vanga	Artamella viridis	1	0	3	4
66	Vangidae	Sickle-billed Vanga	Falculea palliata	0	0	5	5
67	Vangidae	Common Newtonia	Newtonia brunneicauda	+	1	3	4
68	Phoenicopteridae	Lesser Flamingo	Phoeniconaias minor	120	0	0	120
69	Psittacidae	Grey-headed Lovebird	Agapornis canus	1	0	20	21
70	Psittacidae	Vasa Parrot	Coracopsis sp.	7	94	2	103
71	Strigidae	Madagascar Scops-owl	Otus rutilus	1	2	0	3

Table 2. Average mangrove quality in the MANAP in Sep 2019 (max. range 1–6).

	Site	Average (range) mangrove quality	No of mapped mangrove sites
1	Tsangajoly	4.5 (1.5–6.0)	59
2	Andrahangy	4.3 (2.0–5.5)	29
3	Kivalo	3.8 (1.0–5.0)	27

DISCUSSION

To the best of our knowledge, the mangrove quality assessment is the most detailed field-based assessment of mangrove quality in the region to date, and highlights the importance of the MANAP for conservation of this ecosystem in Madagascar. In the following, we briefly discuss our results in the light of Red Listed Species and species that qualify for the >1% Ramsar threshold at the three sites that were investigated.

Three bird species observed during our survey in the MANAP are listed as globally threatened and belong to the five (*Ardea humbloti, Anas bernieri, Haliaeetus vociferoides, Amaurornis olivieri, Cahradrius thoracicus*) restricted range species of global conservation concern that qualify the WTDUTR as Important Bird Area (Project Zicoma 2001).

The Madagascar Teal *Anas bernieri* is endemic to Madagascar and only distributed along the western coastal stretch of the island. It is assessed as per the IUCN

Zöckler et al.



Image 6. Madagascar Heron at Tsangajoly saline ponds.



Image 9. Crab Plovers Dromas ardeola in Andrahangy.



Image 7. African Spoonbill, Grey-headed Gull, White-faced Whistling Duck, and Madagascar Heron in a former shrimp pond at the Lodge de la Saline.



Image 8. Madagascar Three-banded Plover *Charadrius bifrontatus* in brackish water close Baobab Amoreux.

Red List as globally 'Endangered' and with estimated 1,000-1,700 mature individuals (BirdLife International 2016a) possibly the most threatened species observed. The species is well known from the MANAP, specifically Lac Bedo, which is also designated as a Ramsar site. Our survey adds one more occurrence for the Madagascar Teal in Andrahangy, which is about 2km away from Lac Bedo. Young et al. (2014) counted several birds in the salines of Menabe coastal wetlands and warned about fragmentation of the population. In total, we counted 30 birds simultaneously at Tsangajoly (Lodge de la Saline). As the area is large and difficult to survey it is likely that more birds are present. Although it is known that the species occurs in loose groups of up to 40 individuals outside the breeding season, such a high number of individuals at one place suggests that the ponds of the Lodge de la Saline represent a crucial refuge for this species. The total amount of birds (32) equals 1.9-3.2 % of the estimated global population. Population size increased north of the MANAP at Manambolomaty between 1999–2011 (Razanfindrajao et al. 2017).

Madagascar (Black-banded) Plover *Charadrius thoracicus* is assessed as 'Vulnerable' on the IUCN Red List (BirdLife International 2020b). The species is confined to coastal habitats, and in total, we recorded at least 41 individuals in Andrahangy and Kivalo sandy mudflats. The total population has been estimated based on suitable habitat models at around 3,100 (2,700-3,500) individuals (Long et al. 2008); however, due to continuous habitat loss (Zefania & Skekely 2013), this number could already be very much lower today. According to the last IUCN Red List assessment, the 2008 estimate equates to between 1,800 and 2,300 mature individuals. Our 41 individuals, therefore, exceed the 1% (1.7–2.3 %) threshold of the global population of

this species. Individuals observed seem to prefer sandy mudflats only. The area visited in Tsangajoly estuary does not contain many of these habitats. Therefore, it was not surprising not to find the species here, although it was reported to occur in 2016 (www.Ramsar.org). Safford (1993) reported aggregations of (12 individuals) in the Tsiribihina delta as well. In Andrahangy, we recorded at least 26 different birds, all distributed in the southern part. Usually, the bird is observed in groups of 2-10 birds (BirdLife International 2020b), however, congregations of 26 and 15 respectively seem to be unusual and merit special attention. More detailed survey work is necessary and might reveal even higher numbers in the area. The coastal wetlands of the MANAP might be one of their main strongholds along Madagascar's western coast (Young et al. 2014).

Another endemic water bird in the area is the Madagascar Heron Ardea humbloti, listed as globally 'Endangered'. The species prefers coastal wetlands but has also been observed inland (Sartain & Hawkins 2013; BirdLife International 2020b). The total number of mature individuals is estimated at 1,000 (BirdLife International 2016b). A severe threat to this species is the replacement of suitable nesting trees around wetlands. Ten individuals have been reported at Lake Kimanaomby within the MANAP (Chechia 2020). In total, we observed eight birds, all in Tsangajoly (Lodge de la Saline) wetlands, which equals 0.8% of the global population; the true number using the area seems almost certain to exceed the 1% threshold. The species was also recorded in the Tsiribihina delta by Safford (1993) and in 2016 (Ramsar 2020).

Given the short time frame of the survey, this underlines the importance of the wetlands of the MANAP, specifically the lakes and the abandoned shrimp ponds of the Lodge de la Saline, for this species.

The latter applies as well to the Madagascar Fish-Eagle *Haliaeetus vociferoides* (CR) and potentially the Madagascar Sacred Ibis, which are known to exist but could not be recorded during our survey. The Madagascar Sacred Ibis was one of the species given special attention in this study. After consultation with local stakeholders and interviews with local villagers in preparation of the survey, two sites were specifically chosen for the search of this species.

Safford (1993) recorded 44 individuals in Tsiribihina delta and Baie de Borongeny accessed via Tsangajoly (site 1) was listed with 31 birds during the last published Ramsar designation survey in 2016 (Ramsar 2020). Andrianarimisa & Razafimanjato (2010) estimated the total population less than 2,000 individuals and listed 10 individuals from four sites within the MANAP. All interviewed villagers, even in a community at the shoreline of the Baie de Borongeny (site 1), consistently mentioned Andrahangy as the best place to see the Madagascar Sacred Ibis. In general, interviews revealed that the species exists at all three locations. In Andrahangy, a fisherman reported a sighting earlier the same day, however, we were not able to confirm this observation. Although its presence was broadly confirmed by local fishermen, not detecting the species during our survey could be due to its seasonal secretive behaviour, but also due to relatively low numbers of individuals. Interviews suggest the species is still present in the surveyed areas, but challenging and irregularly observed. As the species is most vocally active during the breeding season and roosts in small colonies (Safford & Hawkins 2013), a future survey should be conducted during the breeding and wet season in November-April to increase the chance of detecting the species. Interviews with local fishermen did not reveal any species-specific threats, such as collecting eggs in the area. Egg collection is known to be a major threat for water birds in the MANAP (PAG Menabe Antimena 2014). Individual answers, however, might be influenced by the anxiety of the person interviewed of potential punishment for conducting illegal activity in the PA. As this species is very difficult to confuse with any other species (at least when not in flight), monitoring by community members might be a good solution to conduct surveys more regularly in the future. Overall, our numbers of waterbirds (Tsangajoly >7500; Andrahangy > 2500; Kivalo ~500) is comparable to survey estimates of other IBAs in the Antsalova region further north, specifically the Bemamba and Manambolomaty wetland complex, where waterbird numbers range 266-4,105 across survey sites (see Razafimanjato et al. 2007; Table 1).

Recommendations

We recommend several measures to improve waterbird and mangrove conservation in the area. More emphasis should be put on raising environmental awareness in local communities of the importance of the mangroves for people and nature. Mangrove communities should be included in existing training programs to transfer knowledge of sustainable resource use. For example, mangrove cutting for firewood is a significant driver of mangrove degradation and could be decreased by promoting fuel-efficient stove solutions.

Furthermore, our rapid survey revealed mangrove degradation details, which cannot be achieved using

remote sensing technologies. This knowledge is essential for identifying important sites for mangrove restoration as degraded mangroves can be restored much more easily than those already destroyed. It is, therefore, recommended to extend the degradation assessment to the remaining wetlands in Menabe.

More survey work is needed for the Andrahangy and Kivalo areas which currently lie outside existing Ramsar sites, as they seem to be important for Madagascar Plover, Madagascar Teal, potentially the Madagascar Sacred Ibis, and the Curlew Sandpiper, of which more than 2,000 individuals were counted at Andrahangy alone. It is worth considering an extension of the existing Ramsar site to include the Andrahangy and Kivalo area into the Ramsar site network. Both sites contained mangroves with low levels of degradation. Community projects have been initiated in Kivalo and Andrahangy. Both of them are still running and should be strengthened in the future. Both sites offer excellent opportunities for community-based tourism, but implementation appeared difficult on site, however, additional concepts for conservation benefits of local fishermen have to be developed. The ongoing covid19 crisis shows that community-based tourism should not be the only alternative income strategy for local communities supporting conservation.

The Lodge de la Saline (previously AQUAMEN) at Tsangajoly, a former shrimp farming company that has been turned into a private protected area, seems to be a significant site for the future management of several endemic threatened bird species in the area. Therefore, it is recommended to ensure strong collaboration with the owners and consider integrating the abandoned shrimp ponds to waterbird conservation measures.

REFERENCES

- Andrianarimisa, A. & G. Razafimanjato (2010). Madagascar Sacred Ibis *Threskiornis bernieri:* current population status, distribution, and implications for conservation, pp. 120–130. In: Harebottle, D.M., A.J.F.K. Craig, M.D. Anderson, H. Rakotomanana & M. Muchai (eds). Proceedings of the 12th Pan-African Ornithological Congress, 2008. Cape Town, Animal Demography Unit.
- Baba, S., H.T. Chan & S. Aksornkoae (2013). Useful Products from Mangrove and other Coastal Plants. ISME Mangrove Educational Book Series No. 3. International Society for Mangrove Ecosystems (ISME), Okinawa, Japan, and International Tropical Timber Organization (ITTO), Yokohama, Japan, 99pp.
- BirdLife International (2016a). Anas bernieri. The IUCN Red List of Threatened Species 2016: e.T22680252A92852755. Downloaded on 14 October 2020. https://doi.org/10.2305/IUCN.UK.2016-3.RLTS. T22680252A92852755.en
- BirdLife International (2016b). Ardea humbloti. The IUCN Red List of Threatened Species 2016: e.T22697012A93598644. Downloaded

on 15 October 2020. https://doi.org/10.2305/IUCN.UK.2016-3.RLTS. T22697012A93598644.en

- BirdLife International (2020a). Important Bird Areas factsheet: Wetlands of the Tsiribihina delta and upper Tsiribihina river. Downloaded from http://www.birdlife.org on 17 March 2020.
- **BirdLife International (2020b).** Species factsheets: *Anas bernieri, Ardea humbloti, Charadrius thoracicus.* Downloaded from http:// www.birdlife.org on 01 August 2020.
- Carugati, L., B. Gatto, E. Rastelli, M. Lo Martire, C. Coral, S. Greco & R. Danovaro (2018). Impact of mangrove forests degradation on biodiversity and ecosystem functioning. Scientific Reports 8, pp 1–11. https://doi.org/10.1038/s41598-018-31683-0
- Chechia, A.M. (2020). Population evaluation of Humblot's Heron and Madagascar Fish Eagle at lake Kimanaomby, in new protected area Menabe Antimena. Report. https://doi.org/10.13140/ RG.2.2.18055.96165
- Clausen, A., H. Rakotondrazafy, H.O. Ralison & A. Andriamanalina (2010). Mangrove Ecosystems in Western Madagascar: An Analysis of Vulnerability to Climate Change, WWF Study Report, 24pp.
- Global Forest Watch (2014). World Resources Institute. www. globalforestwatch.org. Accessed on 13 October 2020.
- **Goodman S.M., M.J. Raherilalao & S. Wohlhauser (2018).** Site 85 Menabe Antimena, pp. 1494–1510. In: The Terrestrial Protected Areas of Madagascar. Their History, Description, And Biota. Association Vaharatra, Antananarivo.
- Hamilton, S.E. & D. Casey (2016). Creation of a high spatio-temporal resolution global database of continuous mangrove forest cover for the 21st century (CGMFC-21). *Global Ecology and Biogeography* 25(6): 729–38. https://doi.org/10.1111/geb.12449
- Hawkins, F., R. Safford & A. Skerrett (2015). Birds of Madagascar and the Indian Ocean Islands. Helm Field Guides, Bloomsbury Publishing, 336pp.
- Hudson, M., H. Andrianandrasana, R. Lewis, R. Gerrie & L. Concannon (2019). Unprecedented Rates of Deforestation in Menabe Antimena: Can We Halt This Catastrophic Damage?, Durrell Wildlife Conservation Trust, 22pp, Downloaded on 15. August 2020. https:// www.documentcloud.org/documents/5744009-Durrell-2018-Unprecedented-rates-of.html
- Jones, T., L. Glass, S. Gandhi, L. Ravaoarinorotsihoarana, A. Carro, L. Benson, H. Ratsimba, C. Giri, D. Randriamanatena & G. Cripps (2016). Madagascar's mangroves: quantifying nation-wide and ecosystem specific dynamics, and detailed contemporary mapping of distinct ecosystems. *Remote Sensing* 8(2): 106. https://doi. org/10.3390/rs8020106
- Long, P.R., S. Zefania, R.H. French-Constant & T. Székely (2008). Estimating the population size of an endangered shorebird, the Madagascar Plover, using a habitat suitability model. *Animal Conservation* 11(2): 118–127. https://doi.org/10.1111/j.1469-1795.2008.00157.x
- PAG Menabe Antimena (2014). Plan d'amenagement et de gestion de la nouvelle Aire Protegee Menabe Antimena. Fanamby, Durrell, Ministere de l'Environnement, de l'Ecologie et des Forets, Centre National de Formation, d'Etude et de Recherche sur l' Environnement et Foresterie.
- Project Zicoma (2001). Madagascar, pp. 489–537. In: Fishpool, L.D.C. & M.I. Evans (eds.). Important Bird Areas in Africa and Associated Islands: Priority Sites for Conservation. Pisces Publications & BirdLife International, Newbury & Cambridge, UK, 1129pp..
- Razafimanjato, G., T.S. Sam & R. Thorstrom (2007). Waterbird monitoring in the Antsalova region, western Madagascar. *Waterbirds* 30(3): 441–447. https://doi.org/10.1675/1524-4695(2007)030[0441:WMITAR]2.0.CO;2
- Razafindrajao, F., A.J. Bamford, H.G. Young, A. Andrianarimisa, A.I.B. Aboudou & R.E. Lewis (2017). Reassessing the conservation outlook for Madagascar's endemic Anatidae following the creation of new protected areas. *Wildfowl* 67: 72–86.
- Rasolofo, M.V. (1997). Use of mangroves by traditional fishermen in Madagascar. Mangroves and Salt Marshes 1: 243–253.
- R Core Team (2019). R: A language and environment for statistical

computing. R Foundation for Statistical Computing, Vienna, Austria. URL https://www.R-project.org/. Safford, R.J. (1993). The Madagascar Teal *Anas bernieri*: a preliminary survey from Antsalova to Morondava. *Dodo* 29: 95–102.

Safford, R.J. & A.F.A. Hawkins (eds.) (2013). Birds of Africa. Volume VIII. The Malagasy Region. Helm London, 1024pp.

- Sanderman, J., T. Hengl, G. Fiske, K. Solvik, M.F. Adame, L. Benson, J.J. Bukoski, P. Carnell, M. Cifuentes-Jara, D. Donato, C. Duncan, E.M. Eid, P. Ermgassen, C.J.E. zu, Lewis, P.I. Macreadie, L. Glass, S. Gress, S. Jardine, L. T.G. Jones & E. Landis (2018). A global map of mangrove forest soil carbon at 30 m spatial resolution. *Environmental Research Letters* 13(5): 055002. https://doi.org/10.1088/1748-9326/aabe1c
- Sartain, A. & A.F.A. Hawkins (2013). Madagascar Heron *Ardea humbloti*, pp. 192–194. In: Safford, R.J. & A.F.A Hawkins (eds.). *The Birds of Africa. Vol. VIII: The Malagasy Region*, Christopher Helm, London, 192–193pp.
- Shapiro, H., D. Randriamanantena, H. Kuechle & F. Razafindramasy (2019). The Mangroves of Madagascar: Cover, Status and Trends 2000–2018. WWF Germany, Berlin, and WWF Madagascar, Antananarivo, 39pp.
- Young, H.G., R.P. Young, R.E. Lewis, F. Razafindrajao, Abdallah lahia Bin Aboudou & J.E. Fa (2014). Patterns of waterbird diversity in central western Madagascar: where are the priority sites for conservation? *Wildfowl* 64: 35–53.
- Wetlands International (2012). Waterbird Population Estimates, 5th edition. Wetlands International, Wageningen, The Netherlands. https://www.wetlands.org/publications/waterbird-populationsestimates-fifth-edition/
- Ramsar (2020). Ramsar Sites Information Service, Taxonomic lists, Ramsar site: Mangroves de Tsiribihina, https://rsis.ramsar.org/ris/2302
- Zefania, S. & T. Székely (2013). Madagascar Plover Charadrius thoracicus, pp. 395–397. In: Safford, R.J. & A.F.A. Hawkins (ed.), The Birds of Africa. Vol. VIII: The Malagasy Region. Christopher Helm, London.
- Zinner, D., C. Wygoda, L. Razafimanantsoa, R.T. Rasoloarison, H. Andrianandrasana, J.U. Ganzhorn & F. Torkler (2014). Analysis of deforestation patterns in the central Menabe, Madagascar, between 1973 and 2010. *Regional Environmental Change* 14: 157–166. https://doi.org/10.1007/s10113-013-0475-x
- Zöckler, C., D. Wodehouse & M. Markolf (2021). A Visual Assessment Scale for Rapid Evaluation of Mangrove Degradation, Using Examples from Myanmar and Madagascar. In Mangrove Ecosystem Restoration [Working Title]. IntechOpen. https://doi.org/10.5772/intechopen.95340
- Zöckler, C., D. Wodehouse & M. Markolf (2021). A Visual Assessment Scale for Rapid Evaluation of Mangrove Degradation, Using Examples from Myanmar and Madagascar [Online First], IntechOpen. https://doi.org/10.5772/intechopen.95340 Available from: https://www.intechopen.com/onlinefirst/a-visual-assessment-scale-for-rapid-evaluation-of-mangrove-degradation-using-examples-frommyanmar-a



Author details: DR. CHRISTOPH ZÖCKLER is a free-lance consultant on biodiversity for the Manfred-Hermsen Foundation (MHS), specializing on wetland and water bird conservation. He is currently coordinating the Spoon-billed Sandpiper Task Force of the East Asian Australasian Flyway Partnership (EAAFP). His work also focuses on Arctic migratory Waterbirds and coastal wetlands such as intertidal mudflats and mangroves. SOLOFO NDRINA RAZANAMAHENINA is a Master student at the University of Antananarivo studying breeding behavior of the giant coua. He is also working as project manager for the NGO Chances for Nature in Menabe, Madagascar. DR. MATTHIAS MARKOLF is as a scientist at the University of Göttingen and the German Primate Center. His work focuses on biodiversity conservation and monitoring. He is also Chairman of the NGO Chances for Nature.

Author contribution: All authors conducted field work. MM and SNR organized the survey. CZ & MM wrote the manuscript and analyzed the data.

Acknowledgements: We are very grateful for the financial support of the Stiftung Artenschutz and the Manfred-Hermsen-Foundation. We thank Leon Razafimanantsoa, Rodin Rasoloarison, Dannick Randriamanantena, Sama Zefania, Remis d'Ampataka and numerous local guides for sharing information and logistic support during and ahead of the survey. Roger Safford provided intimate site knowledge and logistical advice. We thank Aristide Andrianarimisa and Roger Safford for very helpful comments on earlier versions of this manuscript. We are grateful as well to the Direction Regionale de Ministère de l'Environnement et du Developpement Durable for the permission of the survey (CAFF/CORE: N°206/19).





The Journal of Threatened Taxa (JoTT) is dedicated to building evidence for conservation globally by publishing peer-reviewed articles online every month at a reasonably rapid rate at www.threatenedtaxa.org. All articles published in JoTT are registered under Creative Commons Attribution 4.0 International License unless otherwise mentioned. JoTT allows allows unrestricted use, reproduction, and distribution of articles in any medium by providing adequate credit to the author(s) and the source of publication.

ISSN 0974-7907 (Online) | ISSN 0974-7893 (Print)

March 2021 | Vol. 13 | No. 3 | Pages: 17847–18058 Date of Publication: 26 March 2021 (Online & Print) DOI: 10.11609/jott.2021.13.3.17847-18058

Short Communications

Occurrence of mammalian small carnivores in Kalakad-Mundanthurai Tiger Reserve,

Western Ghats, India – A. Venkatesh, N. Sridharan, S. Agnes Jeya Packiavathi & K. Muthamizh Selvan, Pp. 17984– 17989

Changed avian assemblage of Savitribai Phule Pune University campus in last four decades – Kiran Choudaj & Varsha Wankhade, Pp. 17990–17998

Sandracottus vijayakumari (Coleoptera: Dytiscidae), a new aquatic beetle species from landslide hit area of Nelliyampathy Forest Range, Western Ghats, Kerala, India – P.P. Anand, P.P. Ashiq, M. Smitha, M. Adhithya, T. Tibin & V. Suresh, Pp. 17999–18003

The genus Basiria Siddiqi, 1959 (Nematoda: Tylenchidae) from Dezful region, Iran – Manouchehr Hosseinvand, Ali Eskandari & Reza Ghaderi, Pp. 18004–18010

A new species of braconid wasp *Meteorus* Haliday (Hymenoptera: Braconidae: Meteorinae) from India

- Zaheer Ahmed, Altaf Hussain Mir & Mohammad Shamim, Pp. 18011-18014

Addition of four woodlice species (Crustacea: Isopoda) to the checklist of Iranian Oniscidea – Yaser Bakhshi, Saber Sadeghi, Hamid Darvishnia & Meysam Dashan, Pp. 18015–18019

Catalogue of selected insect groups of Lalwan Community Reserve and Ranjit Sagar Conservation Reserve, Punjab, India

 Amar Paul Singh, Agni Chandra, Virendra Prasad Uniyal & Bhupendra Singh Adhikari, Pp. 18020–18029

Potential phytophagous insects of *Pteridium revolutum* (Blume) Nakai, an invasive fern – M.S. Arjun & S. Gopakumar, Pp. 18030–18034

Notes

Freshwater medusae Limnocnida indica Annandale, 1911 in the Cauvery Wildlife Sanctuary, Dubare Reserve Forest and Shivanasamudram in Karnataka, India, with a commentary note on the exotic Craspedacusta sowerbii Lankester, 1880 – Naren Sreenivasan & Joshua Barton, Pp. 18035–18038

Actinor radians (Moore, 1878) (Hesperiidae: Hesperiinae: Aeromachini): addition to the butterfly fauna of Haryana, India

- Bitupan Boruah, Rajesh Chahal & Abhijit Das, Pp. 18039-18041

Rediscovery of the rare Desert Grizzled Skipper Spialia doris evanida Butler, 1880 (Hesperiidae: Pyrginae) from the Thar Desert, Rajasthan, India – Shyam Sundar Meena, Anil Tripathi, Vijay Kumar Koli & M. Akram Awan, Pp. 18042–18044

Habitat association and hybridization in woodbrowns (*Lethe nicetas, L. sidonis, & L. dakwania*) (Lepidoptera: Nymphalidae: Satyrinae) in Kedarnath Musk Deer Reserve, western Himalaya

– Arun Pratap Singh & Tribhuwan Singh, Pp. 18045–18049

Begonia flaviflora Hara (Begoniaceae): a new record to the flora of Bhutan – Phub Gyeltshen, Sherab Jamtsho, Sangay Wangchuk & Dhan Bahadur Subba, Pp. 18050– 18053

Revisiting the taxonomy of *Strobilanthes lawsonii* and *S. pushpangadanii* (Acanthaceae), two endemic taxa of Western Ghats, India

 Blessy Cherian, K.M. Prabhukumar, R. Jagadeesan, V.V. Naveen Kumar & Indira Balachandran, Pp. 18054–18058

Publisher & Host



www.threatenedtaxa.org

Article

Decline of White-throated Bushchat *Saxicola insignis* Gray J.E. & J.R. Gray, 1847 (Aves: Passeriformes: Muscicapidae) in Nepal: implications on its global status – Hem Sagar Baral, Tek Raj Bhatt, Bed Kumar Dhakal, Dhiraj Chaudhary, Hemanta Kumar Yadav, Laxman Prasad Poudyal, Hathan Chaudhary, Pradeep Raj Joshi, Carol Inskipp & Rajan Amin, Pp. 17847–17855

Conservation Application

Relocation of a GPS collared conflict Sloth Bear *Melursus ursinus* (Mammalia: Carnivora) in Karnataka, Indiat

 Attur Shanmugam Arun, Shanmugavelu Swaminathan, Yogaraj Pannerselvam, Thomas Robert Sharp, Sydney Rae Stephens, Kartick Satyanarayan & Geeta Seshamani, Pp. 17856– 17864

Communications

Not all gone: the rediscovery of Jaguar (Carnivora: Felidae: Panthera onca) and records of threatened monkeys (Primates: Mammalia) in the Magdalena River Valley of Caldas Department in Colombia, a call for their conservation

– Leonardo Mendieta-Giraldo, Sergio Escobar-Lasso, Esteban Grajales-Suaza & José F. González-Maya, Pp. 17865–17874

First confirmed sightings of Blue Whales Balaenoptera musculus Linnaeus, 1758 (Mammalia: Cetartiodactyla: Balaenopteridae) in the Philippines since the 19th century – Jo Marie Vera Acebes, Joshua Neal Silberg, Timothy John Gardner, Edna Rex Sabater, Angelico Jose Cavada Tiongson, Patricia Dumandan, Diana Maria Margarita Verdote, Christine Louise Emata, Jean Utzurrum & Arnel Andrew Yaptinchay, Pp. 17875–17888

Parasitic infection in captive wild mammals and birds in Bangabandhu Sheikh Mujib Safari Park, Cox's Bazar, Bangladesh

- M. Najmul Hossain, Anita Rani Dey, Nurjahan Begum & Thahsin Farjana, Pp. 17889-17894

A rapid assessment of waterbirds and the mangrove status in the Menabe Antimena Protected Area, Madagascar

- Christoph Zöckler, Solofo Ndrina Razanamaheninina & Matthias Markolf, Pp. 17895-17905

An appraisal of avian species diversity in and around Purulia Town, West Bengal, India – Swastik Mahato, Sudipta Mandal & Dipanwita Das, Pp. 17906–17917

An annotated checklist of amphibians in and around Dampa Tiger Reserve, Mizoram, India – Ht. Decemson, Sushanto Gouda, Lalbiakzuala, Lalmuansanga, Gospel Zothanmawia Hmar, Mathipi Vabeiryureilai & H.T. Lalremsanga, Pp. 17918–17929

Redescription of the bug Aschistocoris brevicornis (Heteroptera: Coreidae) and first report on its life history from northern Maharashtra, India

– Digvijay R. Jadhav, Renuka R. Khairnar, Balasaheb V. Sarode, Swapnil S. Boyane & Hemant V. Ghate, Pp. 17930–17938

A new taxon of *Nacaduba* Moore, 1881 (Lepidoptera: Lycaenidae: Polyommatini) from Agasthyamalais of the Western Ghats, India

- Kalesh Sadasivan, Baiju Kochunarayanan, Rahul Khot & S. Ramasamy Kamaya Naicker, Pp. 17939–17949

Does the size of the butterfly enhance detection? Factors influencing butterfly detection in species inventory surveys

- Anju Velayudhan, Ashokkumar Mohanarangan, George Chandy & S. Biju, Pp. 17950-17962

Dragonflies and damselflies (Insecta: Odonata) of the Kole Wetlands, central Kerala, India – A. Vivek Chandran, Subin K. Jose & Sujith V. Gopalan, Pp. 17963–17971

Distribution and diversity of climbing species in Papum Pare District of Arunachal Pradesh, India

Soyala Kashung, Padma Raj Gajurel & Binay Singh, Pp. 17972–17983

Member

