

The Journal of Threatened Taxa (JoTT) is dedicated to building evidence for conservation globally by publishing peer-reviewed articles online every month at a reasonably rapid rate at www.threatenedtaxa.org. All articles published in JoTT are registered under Creative Commons Attribution 4.0 International License unless otherwise mentioned. JoTT allows unrestricted use, reproduction, and distribution of articles in any medium by providing adequate credit to the author(s) and the source of publication.

Journal of Threatened Taxa

Building evidence for conservation globally


www.threatenedtaxa.org ISSN 0974-7907 (Online) | ISSN 0974-7893 (Print)

COMMUNICATION

IS HABITAT HETEROGENEITY EFFECTIVE FOR CONSERVATION OF BUTTERFLIES IN URBAN LANDSCAPES OF DELHI, INDIA?

Monalisa Paul & Aisha Sultana

26 August 2021 | Vol. 13 | No. 9 | Pages: 19302–19309 DOI: 10.11609/jott.6412.13.9.19302-19309





For Focus, Scope, Aims, and Policies, visit https://threatenedtaxa.org/index.php/JoTT/aims_scope For Article Submission Guidelines, visit https://threatenedtaxa.org/index.php/JoTT/about/submissions For Policies against Scientific Misconduct, visit https://threatenedtaxa.org/index.php/JoTT/policies_various For reprints, contact <ravi@threatenedtaxa.org>

The opinions expressed by the authors do not reflect the views of the Journal of Threatened Taxa, Wildlife Information Liaison Development Society, Zoo Outreach Organization, or any of the partners. The journal, the publisher, the host, and the partners are not responsible for the accuracy of the political boundaries shown in the maps by the authors.

Publisher & Host



Journal of Threatened Taxa | www.threatenedtaxa.org | 26 August 2021 | 13(9): 19302–19309

ISSN 0974-7907 (Online) | ISSN 0974-7893 (Print)

https://doi.org/10.11609/jott.6412.13.9.19302-19309

#6412 | Received 14 July 2020 | Final received 15 July 2021 | Finally accepted 14 August 2021

Is habitat heterogeneity effective for conservation of butterflies in urban landscapes of Delhi, India?

Monalisa Paul¹ & Aisha Sultana²

¹University School of Environment Management, Guru Gobind Singh Indraprastha University, Dwarka, New Delhi 110078, India. ²Biodiversity Parks Program, Centre for Environmental Management of Degraded Ecosystems, University of Delhi, Delhi 110007, India. ¹monalisapaul28@gmail.com (corresponding author), ²aishasultana28@yahoo.com

Abstract: The present study which was conducted in 2015–16 and 2016–17 emphasizes the nine different types of habitats used by 40 listed butterflies in six different urban landscapes of Delhi. Assessment of flowerbeds, grasses, hedges/crops/bushes, artificial light, wet soil/damp patches/humus, trees, open spaces/grounds, bird droppings, and roads/pavements/concrete spaces in conserving butterfly diversity in highly urbanized landscapes by testing the hypothesis that diversity of butterflies across all the habitats are similar, was the focal point of the study. Except for the artificial light and the paved roads or concrete spaces, all other habitats were natural in surroundings. The families Lycaenidae and Nymphalidae had the largest habitat share (26%), whereas the family Hesperiidae had the minimum share (9%). Aravalli Biodiversity Park, New Delhi maintained the serenity of natural ones. Species richness and diversity was the highest at flowerbeds and lowest at the artificial light. The study highlights the choice of heterogeneous habitats by city butterflies to integrate the concept of the urban green spaces into a wide variety of urban development projects which in turn can help their own sustenance.

Keywords: Community, diversity, ecology, generalist, green space, heterogenous, lepidoptera, protected, semi-urban.

Editor: Monsoon J. Gogoi, Bombay Natural History Society, Mumbai, India.

Date of publication: 26 August 2021 (online & print)

OPEN ACCESS

Citation: Paul, M. & A. Sultana (2021). Is habitat heterogeneity effective for conservation of butterflies in urban landscapes of Delhi, India? Journal of Threatened Taxa 13(9): 19302–19309. https://doi.org/10.11609/jott.6412.13.9.19302-19309

Copyright:
[©] Paul & Sultana 2021. Creative Commons Attribution 4.0 International License. JoTT allows unrestricted use, reproduction, and distribution of this article in any medium by providing adequate credit to the author(s) and the source of publication.

Funding: Guru Gobind Singh Indraprastha University, New Delhi through Indraprastha Research Fellowship (IPRF) vide letter no. 1426/2013 is the sole funding agency for this study.

Competing interests: The authors declare no competing interests.

Author details: DR. MONALISA PAUL has completed her PhD from Guru Gobind Singh Indraprastha University, New Delhi and is currently working as a research lead in an NGO "Envirovigyan". She focusses on the biotic interactions of Lepidoptera in urban landscapes of Delhi. She also writes science fictions targeting the plight of the wildlife amidst rising urbanization. DR. AISHA SULTANA is working as Wildlife-Ecologist under Biodiversity parks Programme, University of Delhi. She has 20 years of experience in this field with more than 15 years of professional experience in restoration of degraded ecosystems of Delhi through developing Biodiversity Parks. Her interests focus on population ecology, conservation and restoring degraded habitats of wild animals.

Author contributions: MP—research design, data collection, drafting manuscript, methodology design, critical review, revisions at different stages, editing. AS— conceptualization, data analysis and interpretation, map preparation, drafting manuscript, critical review, editing, revisions at different stages.

Acknowledgements: We thank Guru Gobind Singh Indraprastha University, New Delhi for financial assistance through Indraprastha Research Fellowship vide letter no. 1426/2013 and Indian Agricultural Research Institute, Pusa, New Delhi for giving the permission to conduct the research in their agricultural fields. We also thank Dr. M. Shah Hussain of Aravalli Biodiversity Park, New Delhi for his help. A special mention to Mr. Manish Joshi, Ms. Mandeep Kaur, Ms. Shubhi Malik and Mr. Somnath Sahoo of Guru Gobind Singh Indraprastha University, New Delhi is indispensable for timely suggestions that helped to improve the manuscript.



INTRODUCTION

Studies on urban biodiversity are booming in recent years (Shwartz et al. 2014). Urban ecology is an integral part of such studies, and urban areas have become a research topic due to the recognition that conservation and management of urban habitats and species pose particular challenges (McDonnell et al. 1997; Angold et al. 2006). Butterflies, being diurnal, have often been the focus of urban ecosystems (Ramirez-Restrepo & McGregor-Fors 2017) because they are thought to react rapidly to environmental changes due to their high mobility and short generation time (McIntyre 2000). They are a fundamental part of urban ecology (Rebele 1994; McDonnell et al. 2009), providing important ecosystem and helping people reconnect with nature (Soga & Gaston 2016). Recent research has highlighted the positive role of urban green infrastructure in terms of urban ecology and ecosystem services (De Groot et al. 2002; Tratalos et al. 2007), keeping butterflies in the pivotal point of study as tropical butterflies are disappearing at the fastest rates due to loss of suitable habitat (Brook et al. 2003; Koh 2007) especially in southern Asia.

Delhi is the second largest megacity in the world (Tickell & Ranasinha 2018) and one of the largest contributors to the urban population (about 7.6%) of India, with about 16.8 million inhabitants distributed over 1,485 km² area (Chandramouli & General 2011). Over the last two decades, the population density has increased from nearly 9,340 people/km² in 2001 to 11,297 persons/km² in 2011. Rising urbanisation has a strong influence over the butterfly diversity of the city (Paul & Sultana 2020). The present study was undertaken to understand the importance of different habitat types in the urban landscape of Delhi.

METHODS

Study area

The study area is NCT (National Capital Territory) of Delhi (Figure 1) 28.42 to 28.87 N and 76.83 to 77.35 E which lies in the northern India and spreads over an area of 1,484 km² (573 mi²). It borders the Indian states of Uttar Pradesh to the east and Haryana in the north, west, and south. Two prominent features of the geography of Delhi are the Yamuna flood plains and Delhi ridge. The present study includes six sampling sites: industrial area Mayapuri (MP) 28.64 N,77.13 E, Nehru Park (NP), a city park 28.59 N,77.19 E, agricultural area IARI Pusa (PU) 676)

28.64 N, 77.16 E, suburban residential and institutional area Dwarka (DW) 28.59 N,77.02 E, Aravalli Biodiversity Park (ABP) 28.56 N, 77.15 E restored degraded area as a biodiversity park, and a city forest Northern ridge (NR) 28.69 N,77.22 E.

Data collection

The butterfly sampling was done using the 'Pollard walk' method (Pollard et al. 1993). For each site, the selection of transects was in a random stratified manner depending on the size of the area. Each site was sampled once in a month and thrice in a season using random stratified transects based on the dimensions of the area. At all the sampling sites, three random transects of each 0.5-1 km was selected and every transect was covered in one hour, but at the different time slots of the day: 1000-1200 h,1200-0200 h, and 0200-0400 h. Identification was done using the field guides (Kehimkar 2013; Singh 2017; Smetacek 2017). The classification is based on Kunte et al. (2020). Butterflies were not collected but only photographed for the identification. Field sampling was carried out between April 2015 to March 2017. Data were collected in three distinct periods each year, i.e., (a) pre-monsoon (mid-February to mid-June: comprises spring and summer), (b) monsoon (mid-June to mid-September), and (c) post-monsoon (mid-September to mid-February: comprises autumn and winter). Each site was visited during ideal weather conditions only. Rainy and windy days were avoided. Meteorological data for monthly rainfall and the diurnal temperature were obtained from Regional Meteorological Department of the Indian Meteorological Department, Delhi. Nine different habitats such as flowerbeds, grasses, hedges/ crops/bushes, artificial light, wet soil/damp patches/ humus, trees, open spaces/grounds, bird droppings, and roads/pavements/concrete spaces were chosen at different landscapes of Delhi during this study.

Data analysis

The relationships of complex habitats were depicted using Venn diagram (Figure 2). ' \cap ' symbol denotes intersection between two independent habitats which will include the common species between them. Hedges, crops, and bushes had been clubbed together under a same category (H) because they constitute a collective green cover irrespective of their usage in terms of urban greenery. Likewise, roads, pavements and concrete spaces had been put together in a single group (R) as well as wet soil, damp patches, and humus (W) had been grouped together.

Data analyses were carried out in two phases. First,

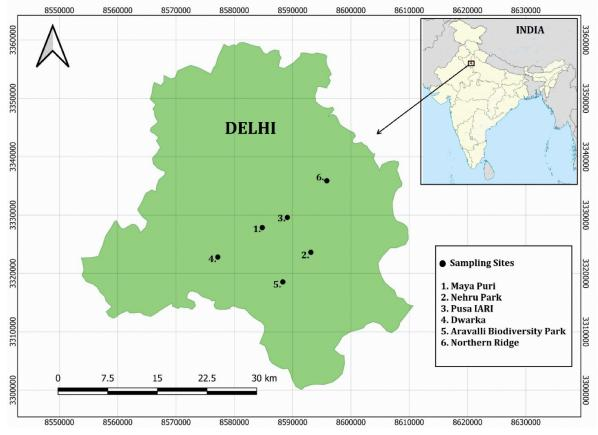


Figure 1. Map of study sites in Delhi.

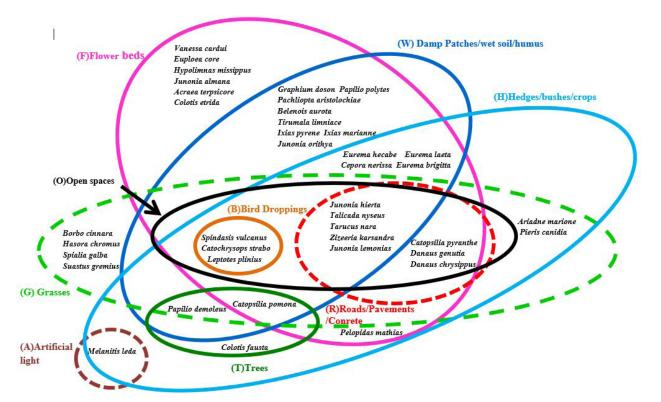


Figure 2. Venn diagram representing 40 species of butterflies in nine habitats across six urban landscapes.

to quantify the diversity of butterfly assemblage at nine different habitats, the following diversity indices, viz., Simpson index of diversity (1 - D) (Romos et al. 2006), Shannon-Wiener index (H') (Henderson 2005; Romos et al. 2006), and Shannon J or evenness index (Henderson 2005; Romos et al. 2006; were calculated using Microsoft Excel 2010.

The second phase of analysis involves statistical interpretation of data. Shapiro-Wilk test and Kolmogorov-Smirnov test were used to check the normality of the data. Further a null hypothesis was proposed that the diversity of butterflies across all nine habitats is similar, i.e., H1= H2= H3= H4= H5= H6= H7= H8= H9, to check the variance between the habitats. ANOVA test was applied over the data set using the software SPSS 23.0 to check the null hypothesis and further post hoc Dunnett T3 test was conducted to check exactly where the difference lies as the variances were not equal for all habitats.

RESULTS

With 11,943 overall sightings, 40 species of butterflies belonging to 30 genera and five families were recorded in nine different habitats (Table 1). The results are summarized in a Venn diagram (Figure 2). The groups of butterflies which lie at the innermost zone exploit the maximum number of habitats as compared to the butterflies lying at the outer periphery. Lycaenidae and Nymphalidae families have 26% of the total share and Hesperiidae family has the least share of 9%. *Hypolimnas misippus* (Schedule I) despite it is widespread in India, *Euploea core* (Schedule IV) though this schedule has little or no importance, and *Cepora nerissa* (Schedule II) though its subspecies *dapha* which is found in northeastern India, is only legally protected (Table 1).

Catochrysops strabo, Leptotes plinius, Talicada nyseus, Tarucus nara, Spindasis vulcanus, & Zizeeria karsandra (family Lycaenidae) and Junonia lemonias & J. hiertha (family Nymphalidae) are the species of butterflies which are placed at the core of the habitat ellipses, indicate that these species choose up to a maximum of six different habitats. Intricate overlapping of the habitats suggests wide range of habitat usage by a species of butterfly.

Flowerbeds alone carry 15% of the total habitat share (Table 2), followed by grasses with 10%, while 2.5% was observed overlapping among various habitats such as hedges, flowerbeds, trees, grasses, and wet soil. *Melanitis leda* (rice crop pest) is the single 626

candidate for the artificial light source, having 2.5% of the independent share, which accidently got noticed during another type of field study at dusk. Overall, the result showed that the generalists can exploit a greater number of habitats compared specialists found only at selected sites. Dwarka has all the nine habitats, and the other five study sites are missing one or more of them (Table 3). Similarly, out of all the nine habitats, bird droppings, trees, grasses, open spaces, damp patches/ wet soil/humus and crops/hedges/bushes were found in all six urban locations. Diversity indices for the habitats are shown in Table 4. The highest values for Simpson diversity index (0.96), Shannon-Wiener index (3.42), and Shannon evenness (0.94) were for the flowerbeds. The artificial light had just one species Melanitis leda, hence all diversity indices were 0.

Difference in the butterfly diversity between habitats was tested using ANOVA (SPSS version 23.0) where habitats were treated as independent variables and butterfly frequency as a dependent variable. This test showed that there was a statistically significant difference in butterfly diversity among nine habitats (F= 8.41, d.f.= 8, 450, p= 0.000). With p value </=0.05, it furthers rejects the null hypothesis of similar diversity of butterflies across all the nine habitats, hereby confirming the alternate hypothesis of considerable variation of butterfly diversity among habitats. Dunnett T3 test showed the pairwise comparisons of the habitats which rejected the null hypothesis (Table 5). Diversity in artificial light was significantly different with the flower beds, grass, hedges, and even with the roadside/ pavements. Similarly, differences in the diversity among bird droppings, grasses, and flowerbeds are significant too. Butterfly diversity in trees was not significantly different from any other habitats (Table 5).

DISCUSSION

Habitat heterogeneity is an important factor for the survival and reproduction of butterflies (Nielsen et al. 2014; Sing et al. 2016). *Danaus chrysippus*, being a generalist species thrived very well in the disturbed habitats and has shown successful colonization in West Africa (Larsen 2005). Generalist species tend to survive better in an urban ecosystem compared with specialist species (Lizée et al. 2015). The species which can extract multiple habitats are best in sustaining themselves in heterogeneous topography (Dapporto & Dennis 2013; Slancarova et al. 2014). *Melanitis leda*, among the forty listed butterflies, is the only one active during dusk and

Butterflies in urban landscapes of Delhi

Table 1. List of 40 butterflies with their respective habitats.

	Scientific name	Habitats visited	WPA 1972 Schedules	IUCN Status
1	Borbo cinnara (Wallace, 1866)	G	_	NA
2	Hasora chromus(Cramer, 1780)	G	-	NA
3	Pelopidas mathias (Fabricius, 1798)	F, H	-	NA
4	Spialia galba (Fabricius, 1793)	G	-	NA
5	Suastus gremius Fabricius, 1798	G	-	NA
6	Catochrysops strabo Fabricius, 1793	B, F, G, H, O, W	-	NA
7	Leptotes plinius (Fabricius, 1793)	B, F, G, H, O, W	_	NA
8	Spindasis vulcanus (Fabricius, 1775)	B, F, G, H, O, W	-	NA
9	Talicada nyseus Guerin–Méneville, 1843	F, G, H, O, R, W	-	NA
10	Tarucus nara (Kollar, 1848)	F, G, H, O, R, W	_	NA
11	Zizeeria karsandra (Moore, 1865)	F, G, H, O, R, W	_	NA
12	Acraea terpsicore (Linnaeus,1758)	F	_	NA
13	Ariadne merione (Cramer, 1777)	G, H	-	NA
14	Danaus chrysippus (Linnaeus, 1758)	F, G, H, O, R	_	LC
15	Danaus genutia (Cramer, 1779)	F, G, H, O, R	_	NA
16	Euploea core (Cramer, 1780)	F	Schedule IV	LC
17	Junonia almana (Linnaeus, 1758)	F	_	LC
18	Junonia hierta (Fabricius, 1798)	F, G, H, O, R, W	_	LC
19	Junonia lemonias (Linnaeus, 1758)	F, G, H, O, R, W	_	NA
20	Junonia orithya (Linnaeus, 1758)	F, W	_	NA*
21	Hypolimnas misippus (Linnaeus, 1764)	F	Schedule I	NA
22	Melanitis leda (Linnaeus, 1758)	А, Н	_	NA
23	Tirumala limniace Cramer, 1775	F, W	_	NA
24	Vanessa cardui (Linnaeus, 1758)	F	_	LC
25	Graphium doson Felder & Felder, 1864	F, W	_	NA
26	Pachliopta aristolochiae (Fabricius, 1775)	F, W	_	LC
27	Papilio demoleus Linnaeus1758	G, H, T, W	_	NA*
28	Papilio polytes Linnaeus 1758	F, W	_	NA
29	Belenois aurota (Fabricius, 1793)	F, W	_	NA
30	Catopsilia pomona Fabricius, 1775	F, G, H, T, W	_	NA
31	Catopsilia pyranthe Linnaeus, 1758	F, G, H, O, R	_	NA
32	Cepora nerissa (Fabricius, 1775)	F, H, W	Schedule II	NA
33	Colotis etrida (Boisduval, 1836)	F	_	NA
34	Colotis fausta Olivier, 1801	Н, Т	_	LC
35	Eurema hecabe (Linnaeus, 1758)	F, H, W		NA
36	Eurema brigitta (Cramer, 1780)	F, H, W	_	LC
37	Eurema laeta Boisduval, 1836	F, H, W	_	NA
38	Ixias pyrene Linnaeus, 1764	F, W	_	NA
39	Ixias marianne Cramer, 1779	F, W		NA
40	Pieris canidia (Sparrman, 1768)	G, H		NA

F—Flowerbeds | G—Grass | H—Hedges/Crops/Bushes | A—Artificial light | W—Wet soil/Damp patches/Humus | T—Tree | O—Open spaces | B—Bird droppings | R—Roads/Pavements/Concrete spaces

Scheduled under Indian Wildlife Protection Act,1972- Schedule I and II: Absolute protection with the highest penalty | Schedule III and IV: Protection with low penalty. IUCN Red List Status: NA—Not yet been assessed | NA*— Not Applicable | LC—Least Concern

Butterflies in urban landscapes of Delhi

Table2. Overlapping of habitats and their percentage of share.

Butterfly habitats	No. of butterfly species	% Share
F	6	15.0%
G	4	10.0%
F∩W	8	20.0%
H ∩ A	1	2.5%
H∩G	2	5.0%
H∩T	1	2.5%
H∩F	1	2.5%
H∩F∩W	4	10.0%
HOTOGOW	1	2.5%
HOTOGOWOF	1	2.5%
R∩O∩G∩H∩F	3	7.5%
B∩H∩O∩G∩W∩F	3	7.5%
RnOnWnGnHnF	5	12.5%

F—Flowerbeds | G—Grass | H—Hedges/Crops/Bushes | A—Artificial light | W— Wet soil/Damp patches/Humus | T—Tree | O—Open spaces | B—Bird droppings | R—Roads/Pavements/Concrete spaces | ∩—Intersection/overlapping of two or more habitats.

attracted to artificial light. It is also a rice pest; hence most were found in the rice fields at IARI Pusa during opportunistic search. *Eurema hecabe* is not a very strong flier and prefers open dry areas and thorny vegetation patches. *Belenois aurota* and *Catopsilia pomona* are fond of sun and flowers hence, their habitat ranges from meadows to gardens to damp patches (Kehimkar 2013).

Increasing urbanization brings challenges from environmental impacts. With the outbreak of COVID-19, as the sky and air are getting unadulterated by the

Table 3. Distribution of habitats across urban landscapes of Delhi.

Urban Landscapes	Dwarka	IARI Pusa	Nehru Park	Mayapuri	Northern	Aravalli Biodiversity	
Habitats	(DW)	(PU)	(NP)	(MP)	Ridge (NR)	Park (ABP)	
Tree	\checkmark	\checkmark	\checkmark	\checkmark	\checkmark	\checkmark	
Flower beds	\checkmark	√	Х	х	х	√	
Grass	\checkmark	√	V	\checkmark	V	√	
Open Spaces	\checkmark	√	√	\checkmark	1	√	
Roads/Pavements/ Concrete spaces	\checkmark	х	√	\checkmark	х	х	
Damp patches/ Wet soil/Humus	\checkmark	\checkmark	V	\checkmark	1	\checkmark	
Artificial light	\checkmark	\checkmark	\checkmark	\checkmark	х	х	
Crops/ Hedges/ Bushes	\checkmark	\checkmark	V	\checkmark	V	√	
Bird Droppings	\checkmark	\checkmark	V	\checkmark	1	√	
Total number of butterflies recorded per site	3050	1456	1298	630	967	4542	

automobile pollutants, there are chances for the more specialist species to cope with the changing environment. With further division of COVID-19 hotspot zones into red (areas where large outbreaks and symptoms of corona infection were seen), orange (areas where no new cases were registered in the last 14 days), and green (noninfected areas of the country) the chances of reviving city butterflies increase manifold. Dwarka came under red zone according to the list of Delhi government containment areas, 2020. Hence, further investigation at the various sectors of Dwarka pertaining to different habitats of butterflies could be an interesting comparative study. Dwarka is a sub city which is planned in a way to accommodate surplus population of one million people by building residential societies that constitute 49% of total land use distribution. Hence, because of semi-urban developments, man-made habitats like paved roads or concrete spaces came along with the natural habitats. Similarly, Mayapuri, an industrial and commercial landscape has all the eight habitats except for the flowerbeds which are very prominent in attracting the butterflies for nectaring. Aravalli Biodiversity Park on the other end has been a protected area which minimizes the usage of non-natural manifestations to protect the serenity of the place. It is rich with lush green native vegetation and native nectar rich flowers suitable to act as butterfly attractants. Northern ridge being a city forest also share the similar kind of environment as of Aravalli Biodiversity Park but due to human encroachment and trespassing, flowerbeds were missing. IARI Pusa is an agricultural setup where crops were abundant. Seasonal flower beds of the ongoing crops were regularly seen. Concrete spaces were completely curtailed. Likewise,

Table 4. Various diversity indexes for the habitats.

Diversity indices	F	G	н	A*	w	т	0	В	R
Shannon'	3.42	3.3	3.23	0	3.08	2.75	2.84	2.37	3.03
Shannon J	0.94	0.92	0.93	0	0.94	0.88	0.94	0.87	0.91
Simpson 1-D	0.96	0.95	0.95	0	0.95	0.92	0.93	0.91	0.93

F—Flowerbeds | G—Grass | H—Hedges/Crops/Bushes | A—Artificial light | W—Wet soil/Damp patches/Humus | T—Tree, O—Open spaces | B—Bird droppings | R—Roads/Pavements/Concrete spaces | A*—Artificial light had only single species reported hence the diversity index is 0.

Table 5. Pairwise comparison of habitats at alpha =0.05.

Habitats	Dunnett T3 value	Significance value
F and A	5.227	p = 0.000
F and O	3.57	p = 0.003
F and B	4.609	p = 0.000
G and A	4.661	p = 0.000
G and O	3.003	p = 0.029
G and B	4.042	p = 0.000
H and A	3.74	p = 0.001
H and B	3.122	p = 0.010
A and R	4.205	p = 0.000
B and R	3.586	p = 0.004

F—Flowerbeds | G—Grass | H—Hedges/Crops/Bushes | A—Artificial light | W— Wet soil/Damp patches/Humus | T—Tree | O-Open spaces | B—Bird droppings | R—Roads/Pavements/Concrete spaces | Significant values are marked in red.

Nehru Park is a city park in the heart of Lutyen's Delhi. Though, lush green grass sheets and other eight habitats were suitably present, but flower beds were completely missing from such a park. Park adoption schemes by Delhi Developmental Authority (DDA) in 2019 envisages adoption of certain DDA parks by willing agencies for development and maintenance as per the norms of urban green belt. Municipal Corporation of Delhi (MCD) reports Delhi to have 18,000 parks constituting 20% of green cover that is further planned to increase to 33% in coming years. Hence, preservation of natural landscapes adjoining the city will likely to be crucial for effective urban butterfly conservation (Koh & Sodhi 2004). A wellresearched land use planning should be done to ensure sustainability of urban green spaces and the habitats.

CONCLUSION

During a two-year survey and examination of Lepidoptera from Delhi, it is enigmatic to know about the habitats supporting butterflies in urban ecosystem. This lockdown effect is an opportunity not only for the butterfly experts but also for the amateurs to cultivate a butterfly garden at home. This will not only act as a screen free time (no use of electronic device like laptops, mobile phones or television sets) to the youngsters but also prove to be a quality family time to engage with the nature. Further investigations with respect to ecology of butterflies and urban habitats could enlarge the vision of conservation of butterfly communities and help in implementing stern government policies to regulate irresponsible conducts. Therefore, it is not only the prime responsibility of the civic bodies of the city to increase green cover of Delhi but also the residents to glorify terrace gardening, window nurseries and verandah horticulture, keeping in mind the requirements of nectar plants for adult butterflies as well as the larval host plants for the sustenance of this magnificent lepidopteran group in urban nooks of Delhi.

REFERENCES

- Angold, P.G., J.P. Sadler, M.O. Hill, A. Pullin, S. Rushton, K. Austin, E. Small, B. Wood, R. Wadsworth, R. Sanderson & K. Thompson (2006). Biodiversity in urban habitat patches. *Science of the Total Environment* 360: 196–204. https://doi.org/10.1016/j. scitotenv.2005.08.035
- Brook, B.W., N.S. Sodhi & P.K.L. Ng (2003). Catastrophic extinctions follow deforestation in Singapore. *Nature* 424(6947): 420–423. https://doi.org/10.1038/nature01795
- Chandramouli, C. & R. General (2011). *Census of India 2011*. Provisional Population Totals. Government of India, New Delhi, India, 409–413pp.
- Dapporto, L. & R.L. Dennis (2013). The generalist–specialist continuum: testing predictions for distribution and trends in British butterflies. Biological Conservation 157: 229–236. https://doi. org/10.1016/j.biocon.2012.09.016
- De Groot, R.S., M.A. Wilson & R.M. Boumans (2002). A typology for the classification, description and valuation of ecosystem functions, goods, and services. *Ecological Economics* 41(3): 393–408. https:// doi.org/10.1016/S0921-8009(02)00089-7
- Delhi Developmental Authority (2019). DDA's adoption of park policy. In: Systems Department of DDA. Accessed 15 April 2020. http://dda. org.in/ddaparksadoption/Home.aspx
- Delhi Government Health and Welfare Department (2020). COVID-19 hotspots in Delhi. Accessed 31May 2020. http://health.delhigovt. nic.in/wps/wcm/connect/doit health/Health/Home/Covid19/
- Henderson, P.A. (2005). *Practical methods in ecology*. Blackwell Publishers, United Kingdom, 148pp.
- Kehimkar, I. (2013). The Book of Indian Butterflies. Bombay Natural History Society (BNHS), Oxford University Press, New Delhi, India, 497pp.

Butterflies in urban landscapes of Delhi

- Koh, L.P. & N.S. Sodhi (2004). Importance of reserves, fragments, and parks for butterfly conservation in a tropical urban landscape. *Ecological Applications* 14: 1695–1708. https://doi. org/10.1890/03-5269
- Koh, L.P. (2007). Impacts of land use change on South-east Asian forest butterflies: a review. *Journal of Applied Ecology* 44: 703–713. https://doi.org/10.1111/j.1365-2664.2007.01324.x
- Kunte, K., S. Sondhi & P. Roy (2020). Butterflies of India, v. 2.86. Indian Foundation for Butterflies. https://www.ifoundbutterflies.org/. Electronic version accessed 2 April 2020.
- Larsen, T.B. (2005). Butterflies of West Africa. Apollo Books, Svendborg, Denmark, 595 pp.
- Lizée, M.H., T. Tatoni & M. Deschamps-Cottin (2015). Nested patterns in urban butterfly species assemblages: Respective roles of plot management, park layout and landscape features. *Urban Ecosystems* 19: 205–224. https://doi.org/10.1007/s11252-015-0501-5
- McDonnell, M.J., A.K. Hahs & J.H. Breuste (2009). Ecology of cities and towns: a comparative approach. Cambridge University Press, United Kingdom, 746pp.
- McDonnell, M.J., S.T.A. Pickett, P. Groffman, P. Bohlen, R.V. Pouyat, W.C. Zipperer, R.W. Parmelee, M.M. Carreiro & K. Medley (1997). Ecosystem processes along an urban-to-rural gradient. Urban Ecosystems 1(1): 21–36. https://doi.org/10.1007/978-0-387-73412-5_18
- McIntyre, N.E. (2000). Ecology of urban arthropods: a review and a call to action. Annals of the Entomological Society of America 93: 825–835. https://doi.org/10.1603/0013-8746(2000)093[0825:EOU AAR]2.0.CO;2
- Nielsen, A.B., M.V.D. Bosch, S. Maruthaveeran & C.K.V.D. Bosch (2014). Species richness in urban parks and its drivers: A review of empirical evidence. *Urban Ecosystems* 17: 305–327. https://doi. org/10.1007/s11252-013-0316-1
- Paul, M. & A. Sultana (2020). Studies on butterfly (Insecta: Lepidoptera) diversity across different urban landscapes of Delhi, India. Current Science 118(5): 819–827.
- Pollard, E., C.A.M. Van Swaay & T.J. Yates (1993). Changes in butterfly numbers in Britain and The Netherlands, 1990–91. Ecological Entomology 18(1): 93–94. https://doi. org/10.1111/j.1365-2311.1993.tb01086.x
- Ramirez-Restrepo, L. & I. McGregor-Fors (2017). Butterflies in the city: a review of urban diurnal Lepidoptera. Urban Ecosystems 20: 171–182. https://doi.org/10.1007/s11252-016-0579-4

- Rebele, F. (1994). Urban ecology and special features of urban ecosystems. *Global Ecology and BiogeographyLetters* 4(6): 173–187.
- Romos, S., R.K. Cowen, P. Re, A.A. Bordalo (2006). Temporal and Spatial distribution of larval fish assemblages in the Lima estuary (Portugal). *Estuarine, Coastal and Shelf Science* 66(1–2): 303–314. https://doi.org/10.1016/j.ecss.2005.09.012


https://doi.org/10.2307/2997649

- Shwartz, A., A. Turbe, R. Julliard, L. Simon & A.C. Prevot (2014). Outstanding challenges for urban conservation research and action. *Global Environmental Change* 28: 39–49. https://doi.org/10.1016/j. gloenvcha.2014.06.002
- Sing, K.W., H. Dong, W.Z. Wang & J.J. Wilson (2016). Can butterflies cope with city life? Butterfly diversity in a young megacity in Southern China. *Genome* 59: 751–761. https://doi.org/10.1139/ gen-2015-0192
- Singh, A.P. (2017). Butterflies of India, Om Books International, India,183pp.
- Slancarova, J., J. Benes, M. Kristynek, P. Kepka & M. Konvicka (2014). Does the surrounding landscape heterogeneity affect the butterflies of insular grassland reserves? A contrast between composition and configuration. *Journal of Insect Conservation* 18(1): 1–12. https:// doi.org/10.1007/s10841-013-9607-3
- Smetacek, P. (2017). A Naturalist's Guide to the Butterflies of India, Pakistan, Nepal, Bhutan, Bangladesh, and Sri Lanka. John Beaufoy Publishing Limited and Prakash Books, Delhi, India,117 pp.
- Soga, M. & K.J. Gaston (2016). Extinction of experience: the loss of human- nature interactions. *Frontiers in Ecology and the Environment* 14(2): 94–101. https://doi.org/10.1002/fee.1225
- Tickell, A. & R. Ranasinha (2018). Delhi: new writings on the megacity. Journal of Post-Colonial Writings 54 (3): 297–306. https://doi. org/10.1080/ 17449855.2018.1461977
- Tratalos, J., R.A. Fuller, P.H. Warren, R.G. Davies & K.J. Gaston (2007). Urban form, biodiversity potential and ecosystem services. Landscape and Urban Planning 83:308–317. https://doi. org/10.1016/j.landurbplan.2007.05.003
- Winter, S. & G.C. Möller (2008). Habitats in lowland beech forests as monitoring tool for nature conservation. *Forest Ecology and Management* 255(3-4): 1251–1261. https://doi.org/10.1016/j. foreco.2007.10.029



626

The challenges of the climate crisis are frustrating. Learn to lead to make a positive change.



The Ram Hattikudur Advanced Training in Conservation (RHATC) is a four-month residential course mentored by Indian and international experts. The course will bridge the gap between academics and on-ground conservation realities by equipping you with knowledge, tools, and an understanding of global conservation issues.

Challenge yourself

- Resolve conservation challenges.
- Develop skills in assessments and planning.
- Exposure to real-time conservation needs.
- A window into conservation NGOs.
- Potential opportunities for internship,
- Potential job opportunities with conservation organizations.
- Pursue conservation careers
- Potential to start your own organization.
- Exposure to conservation experts.
- Develop leadership skills.

Apply now!

Applications open: 09 August 2021 Application last date: 31 August 2021 Course start date: 12 October 2021

> To know more visit: www.rhatc.zooreach.org









The Journal of Threatened Taxa (JoTT) is dedicated to building evidence for conservation globally by publishing peer-reviewed articles online every month at a reasonably rapid rate at www.threatenedtaxa.org. All articles published in JoTT are registered under Creative Commons Attribution 4.0 International License unless otherwise mentioned. JoTT allows allows unrestricted use, reproduction, and distribution of articles in any medium by providing adequate credit to the author(s) and the source of publication.

ISSN 0974-7907 (Online) | ISSN 0974-7893 (Print)

August 2021 | Vol. 13 | No. 9 | Pages: 19191–19390 Date of Publication: 26 August 2021 (Online & Print) DOI: 10.11609/jott.2021.13.9.19191-19390

Review

Wild ungulates in Jordan: past, present, and forthcoming opportunities – Ehab Eid & David Mallon, Pp. 19338–19351

Viewpoint

The captive population of the Lion-tailed Macaque Macaca silenus (Linnaeus, 1758). The future of an endangered primate under human care – Nilofer Begum, Werner Kaumanns, Alexander Sliwa & Mewa Singh, Pp. 19352–19357

Short Communication

Jaguar Panthera onca (Linnaeus, 1758) (Mammalia: Carnivora: Felidae) presumably feeding on Flathead Catfish *Pylodictis olivaris* (Rafinesque, 1818) (Actinopterygii: Siluriformes: Ictaluridae) at Aros and Yaqui rivers, Sonora, Mexico – Juan Pablo Gallo-Reynoso, Pp. 19358–19362

Notes

Life near a city: activity pattern of Golden Jackal Canis aureus Linnaeus, 1758 (Mammalia: Carnivora: Canidae) in a habitat adjoining Bhubaneswar, India – Subrat Debata, Pp. 19363–19366

Chemical immobilisation of a Eurasian Lynx *Lynx lynx* (Linnaeus, 1758) (Mammalia: Carnivora: Felidae) with ketamine-dexmedetomidine mixture in Ladakh, India – Animesh Talukdar & Pankaj Raina, Pp. 19367–19369

White-bellied Heron Ardea insignis in Hkakabo Razi Landscape, northern Myanmar – Myint Kyaw, Paul J.J. Bates, Marcela Suarez-Rubio, Bran Shaung, Han Nyi Zaw, Thein Aung, Sai Sein Lin Oo & Swen C. Renner, Pp. 19370–19372

Range extension of the Common Slug Snake Pareas monticola (Cantor, 1839) (Reptilia: Squamata: Pareidae): a new family record for Nepal – Dipa Rai, Manoj Pokharel & Tapil P. Rai, Pp. 19373–19375

First record of *Mantispilla indica* (Westwood, 1852) (Neuroptera: Mantispidae) from the Western Ghats, India – T.B. Suryanarayanan & C. Bijoy, Pp. 19376–19379

A new distribution record of the Western Ghats endemic damselfly *Melanoneura bilineata* Fraser, 1922 (Insecta: Odonata) from Maharashtra, India – Yogesh Koli & Akshay Dalvi, Pp. 19380–19382

A new record of the Emerald Striped Spreadwing Lestes viridulus Rambur, 1842 (Zygoptera: Lestidae) from Nepal – Manoj Sharma, Pp. 19383–19385

Rediscovery of the Bhutan Primrose *Primula jigmediana* W.W. Smith (Angiosperms: Primulaceae) after 87 years in Bumdeling Wildlife Sanctuary, Bhutan – Tez B. Ghalley, Tshering Dendup, Karma Sangay & Namgay Shacha, Pp. 19386–19388

First report of *Golovinomyces* sp. causing powdery mildew infection on *Dyschoriste nagchana* in Western Ghats of India – Sachin Vasantrao Thite, Pp. 19389–19390

Publisher & Host



www.threatenedtaxa.org

Articles

On the impact of earthquake-induced landslides on Red Panda Ailurus fulgens (Mammalia: Carnivora: Ailuridae) habitat in Langtang National Park, Nepal – Yogesh Rana Magar, Man Kumar Dhamala, Ajay Mathema, Raju Chauhan & Sijar Bhatta, Pp. 19191–19202

Rhesus Macaque *Macaca mulatta* (Mammalia: Primates: Cercopithecidae) in a human-modified landscape: population, activity budget, and societal perceptions in Bangladesh

– Sufia Akter Neha, Mohammad Ashraf Ul Hasan, Mohammad Abdul Baki & Subrina Sehrin, Pp. 19203–19211

Factors affecting the species richness and composition of bird species in a community managed forest of Nepal

 Bishow Poudel, Bijaya Neupane, Rajeev Joshi, Thakur Silwal, Nirjala Raut & Dol Raj Thanet, Pp. 19212–19222

Communications

A large mammal survey in Koyli Alpha Community Wildlife Reserve and its surroundings in the Great Green Wall extension area in Senegal – Anna Niang & Papa Ibnou Ndiaye, Pp. 19223–19231

Blackbuck Antilope cervicapra (Mammalia: Cetartiodactyla: Bovidae) estimates in human-dominated landscape in Aligarh, Uttar Pradesh, India – Mujahid Ahamad, Jamal A. Khan & Satish Kumar, Pp. 19232–19238

Diet of Leopards *Panthera pardus fusca* inhabiting protected areas and human-dominated landscapes in Goa, India

– Bipin S. Phal Desai, Avelyno D'Costa, M.K. Praveen Kumar & S.K. Shyama, Pp. 19239– 19245

First record of interspecies grooming between Raffles' Banded Langur and Long-tailed Macaque

– Zan Hui Lee , Andie Ang & Nadine Ruppert, Pp. 19246–19253

Photographic evidence of Red Panda Ailurus fulgens Cuvier, 1825 from West Kameng and Shi-Yomi districts of Arunachal Pradesh, India – Moktan Megha, Sylvia Christi, Rajesh Gopal, Mohnish Kapoor & Ridhima Solanki, Pp. 19254–19262

On the reproductive biology of the invasive Armoured Sailfin Catfish *Pterygoplicthys pardalis* (Castelnau, 1855) (Siluriformes: Loricariidae) from the natural drainages in Thiruvananthapuram, India

- Smrithy Raj, Suvarna S. Devi, Amrutha Joy & A. Biju Kumar, Pp. 19263-19273

On the high bird diversity in the non-protected regions of Trashiyangtse District in Bhutan

– Lam Norbu, Phuntsho Thinley, Tandin Wangchuck, Ugyen Dechen, Lekey Dorji, Tshering Choephel & Pasang Dorji, Pp. 19274–19292

Population status and distribution of the Critically Endangered Bengal Florican Houbaropsis bengalensis in the grassland of Koshi Tappu Wildlife Reserve, Nepal – Ritika Prasai, Hemanta Kafley, Suraj Upadhaya, Swosthi Thapa, Pratistha Shrestha, Alex Dudley & Yajna Prasad Timilsina, Pp. 19293–19301

Is habitat heterogeneity effective for conservation of butterflies in urban landscapes of Delhi, India?

- Monalisa Paul & Aisha Sultana, Pp. 19302-19309

A preliminary checklist of moths (Lepidoptera: Heterocera) from Gangajalghati, Bankura, West Bengal, India – Ananya Nayak, Pp. 19310–19323

First report of three species of the genus *Diaphanosoma* (Crustacea: Cladocera: Sididae) from Jammu waters (J&K), India – Nidhi Sharma & Sarbjeet Kour, Pp. 19324–19337